

Agenda

INTRODUCTIONS

- Project Team
- Town Staff
- Harbor and Waterfront Committee
- Next Era Energy, Florida Power & Light

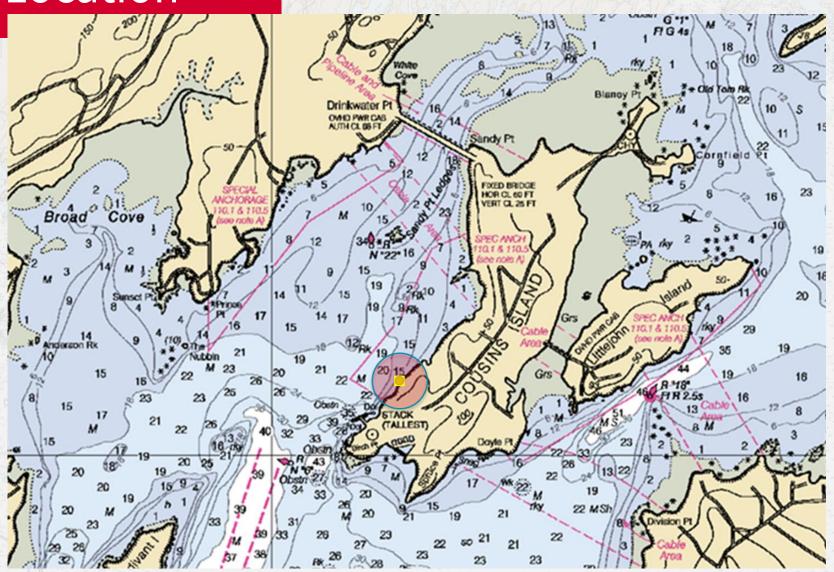
PRESENTATION

- Existing Facilities
- Proposed Improvements

QUESTIONS/COMMENTS



Site Location





Existing Site

LAND USE

- Erosion
- No room to expand buffers or add Parking
- Popularity of Site crowding out some users.

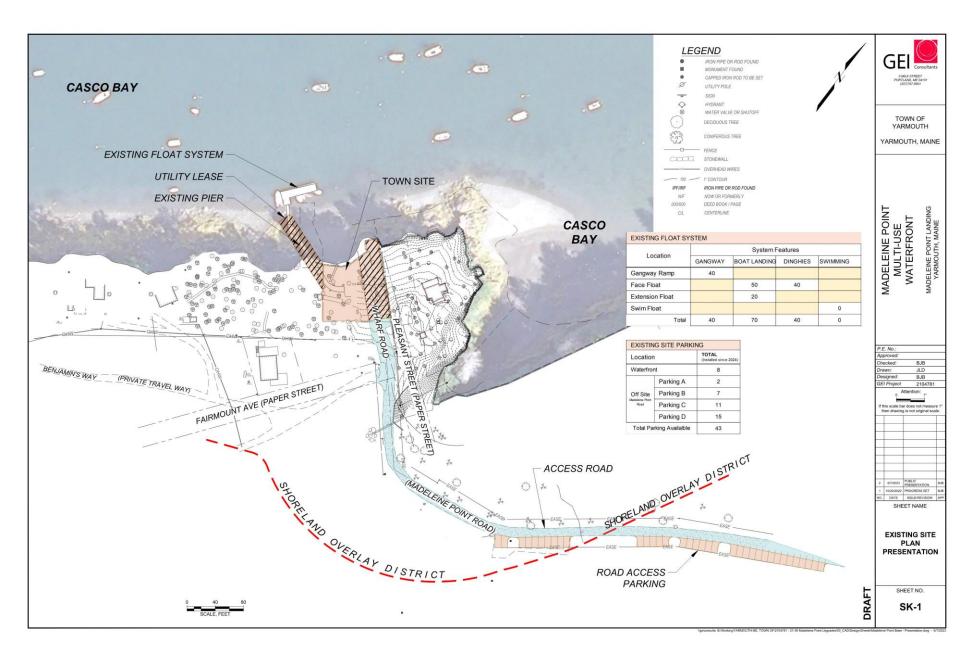
PIER AND FLOAT SYSTEM

- Does not accommodate Swimmers well
- Face dock in 4-ft at Low water

MOORING FIELD

5-year waiting List





















Multi-Use Facility

- FISHERMEN and FISHERWOMEN
- RECREATIONAL BOATERS
- PADDLECRAFT USERS
- BEACH GOERS & SWIMMERS
- TOWN RESIDENTS, GUESTS AND DOG WALKERS
- AQUACULTURE- Offseason Interest



SITE ACCESS

April to November

- Recreational Boaters
- Swimmers
- Commercial Fisher people
- Site Users

November to April

- Reduced Commercial Use
- Site Users

MODE

- CAR OR TRUCK
- ON FOOT OR BICYCLE
- BY BOAT



Design Criteria

SEASONAL AND YEAR-ROUND PIER/FLOAT REQUIREMENTS

MOORING FIELD CAPACITY AND WAITING LIST


DINGHY CAPACITY

PARKING CAPACITY

ADA REQUIREMENTS

LAND AREA





Proposed Improvements

LAND USE

- Expanded Waterfront
- Dedicated Off-Street Parking

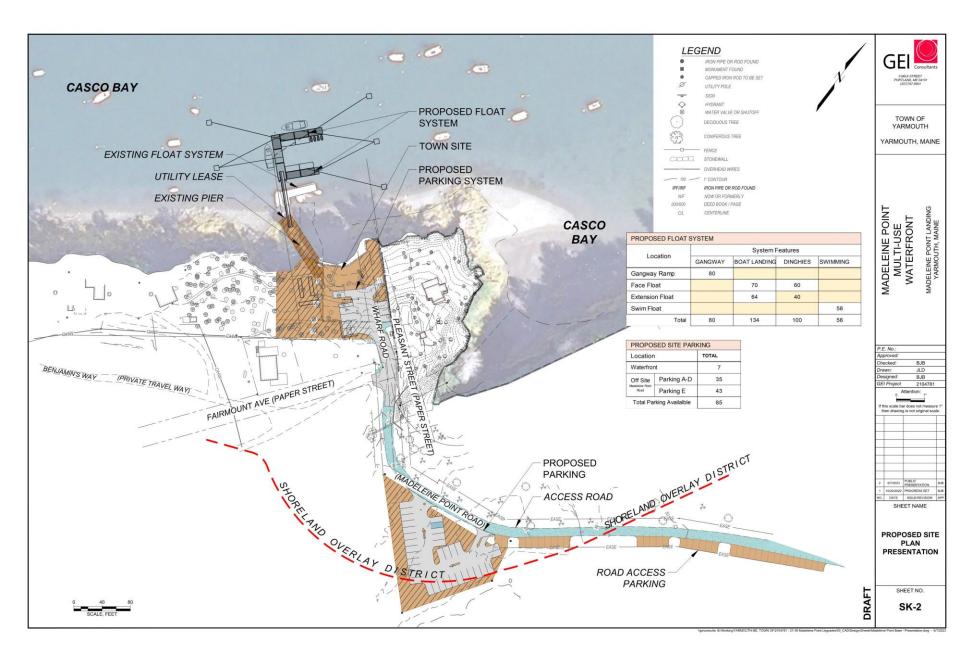
PIER AND FLOAT SYSTEM Upgrades

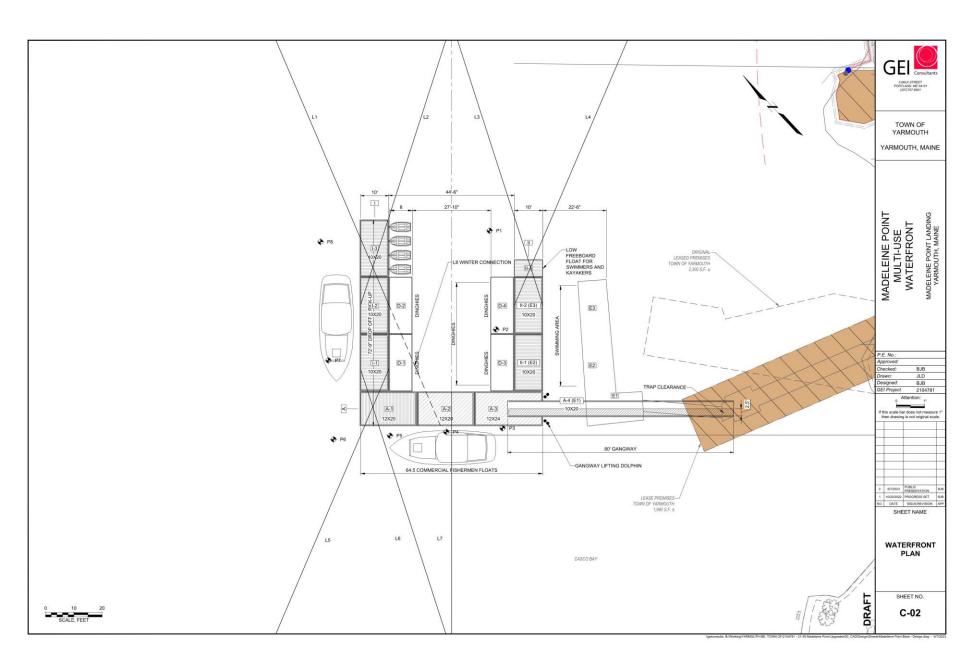
- Added Floats
- ADA Gangway

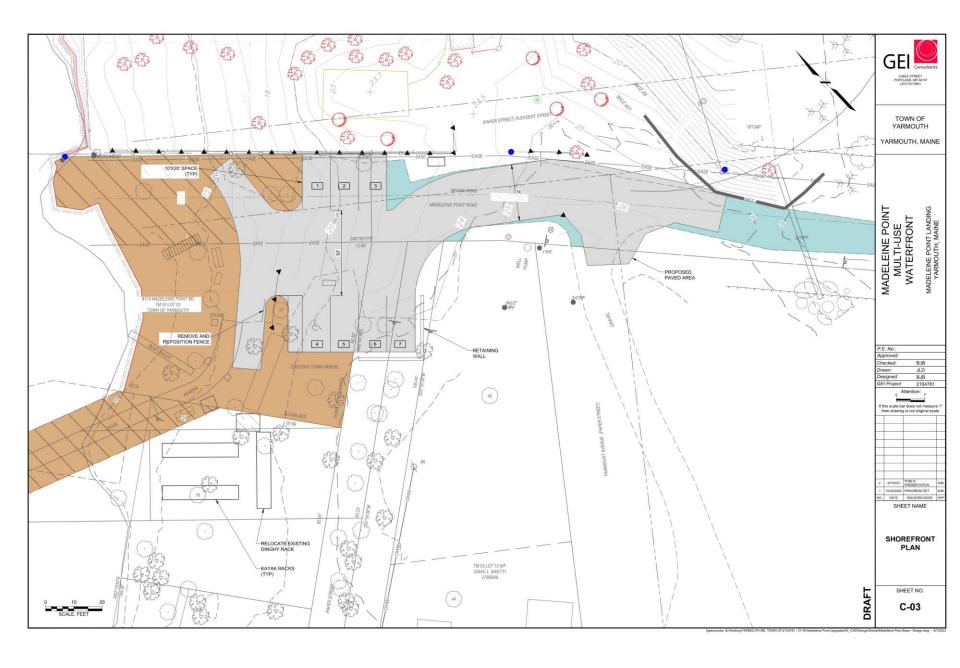
MOORING FIELD

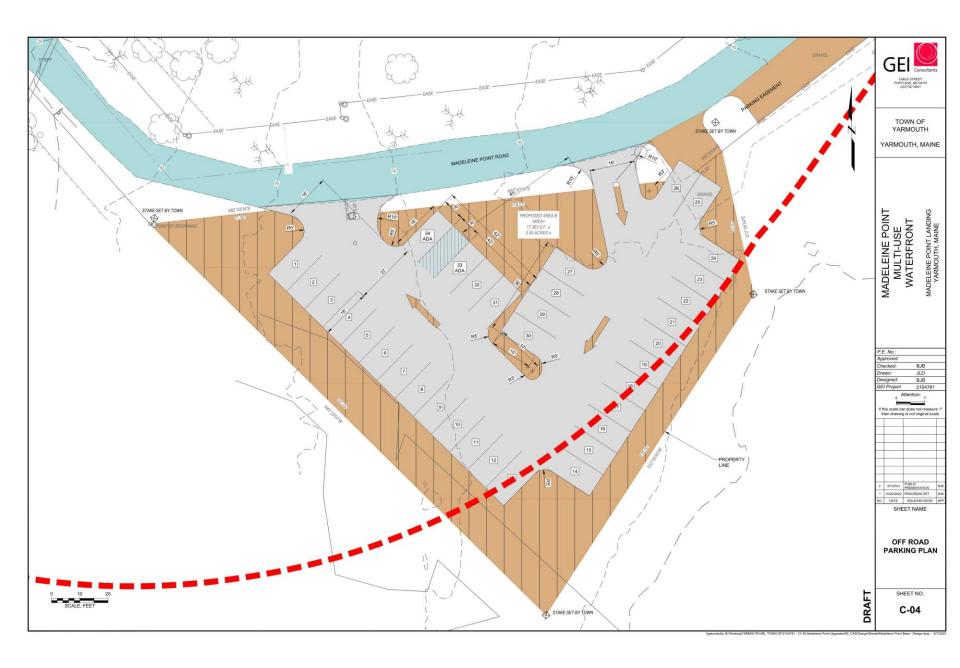
Additional Spaces Available











THANK YOU!

Barney Baker P.E.
Coastal Practice Leader
207-347-2370
bbaker@geiconsultants.com



Consulting Engineers and Scientists

QUESTIONS/ FEEDBACK

HOW DO YOU USE THE SITE?

WHAT DO YOU NOT LIKE ABOUT THE EXISING SITE USE?

WHAT IMPROVEMENTS WOULD YOU LIKE TO SEE?

HOW SHOULD THE SITE BE IMPROVED?



