





#### **SUPPLEMENTAL**

**CITY CLERKS: PLEASE POST** 

#### AGENDA

### PALOS VERDES PENINSULA REGIONAL CONTRACT LAW COMMITTEE

THURSDAY, MAY 13, 2021 7:30 A.M.\*

#### VIRTUAL MEETING

Pursuant to Section 3 of <u>Executive Order N-29-20</u>, issued by Governor Gavin Newsom on March 17, 2020, the meeting of the Regional Contract Law Committee for Thursday, May 13, 2021, at 7:30 a.m.\*, will be conducted via teleconference using the Zoom platform. Please see separate cover for public participation options.

\* Meeting will begin immediately following the preceding Peninsula Public Safety Committee meeting

- 1. CALL TO ORDER
- 2. ROLL CALL
- 3. PUBLIC COMMENT

**NOTE:** This is the appropriate time for members of the public to make comments regarding items not listed on this agenda. Pursuant to the Brown Act, no action will take place on any items not listed on the agenda.

- 4. APPROVAL OF MINUTES
  - A. MINUTES OF FEBRUARY 11, 2021
- 5. OLD BUSINESS

NONE.

Agenda Palos Verdes Peninsula Regional Contract Law Committee May 13, 2021 Page 1 of 2

#### 6. **NEW BUSINESS**

- A. CONSIDER AND APPROVE A PURCHASING POLICY FOR THE REGIONAL CONTRACT LAW CITIES (RPV)
- B. QUARTERLY LAW ENFORCEMENT/TRAFFIC/COMMUNITY OUTREACH REPORT (VERBAL REPORT)
- C. MCCORMICK AMBULANCE UPDATE (VERBAL REPORT)

## 7. OTHER MATTERS FROM REGIONAL LAW ENFORCEMENT COMMITTEE MEMBERS

A. REGIONAL CONTRACT LAW CITIES LOGO ON SHERIFF'S VEHICLES (RPV)

**NOTE:** This is the appropriate time for Committee Members to direct the placement of items for future action on upcoming agendas.

#### 8. ADJOURNMENT

A. Next regular meeting Thursday, August 12, 2021 at 7:30 a.m. immediately following the preceding Peninsula Public Safety Committee meeting.



## City of Rolling Hills

Pursuant to Section 3 of Executive Order N-29-20, issued by Governor Gavin Newsom on March 17, 20202, the meeting of the Peninsula Public Safety Committee and the Peninsula Regional Contract Law Committee for Thursday, May 13, 2021, at 7:30am, will be conducted via teleconference using the Zoom platform.

Those members of the public wishing to participate may do so in the following ways:

- 1. Viewing the "live" meeting: To view the City Council meeting live, email Connie Viramontes at <a href="mailto:cityclerk@cityofrh.net">cityclerk@cityofrh.net</a> with you name and contact information prior to 3pm on Wednesday prior to the meeting. Upon successful submission, you will receive an email with further instructions on how to connect to the meeting.
- 2. Comments on non-agenda and specific agenda item(s): If you wish to make a comment, please submit via email to Connie Viramontes at <u>cityclerk@cityofrh.net</u>. Comments received by 3pm on the Wednesday prior to the meeting will be forwarded to the Committees prior to the meeting for consideration. Comments received after 3pm on the Wednesday prior to the meeting will not be read during the meeting.
- 3. Comments on non-agenda and specific agenda item(s) during the "live" meeting: If you are watching the meeting live and wish to make a comment on an agenda item, as it is being heard, you may submit your brief comment using the following methods below. Please note that there is a maximum allowance of 3 minutes per individual comment, subject to the Chair's direction. Your comment will be read or heard during the meeting, if received in real time and prior to the commencement of that item.
  - a. Email: Comments will be accepted via email at <a href="mailto:cityclerk@cityofrh.net">cityclerk@cityofrh.net</a> during the meeting, prior to the close of the public comment portion on an item or during public comments for non-agenda items, and read aloud into the record with a maximum allowance of 3 minutes per individual comment, subject to the Chair's discretion.
  - b. Telephone: If you wish to speak during the meeting, email Connie Viramontes at <a href="mailto:cityclerk@cityofrh.net">cityclerk@cityofrh.net</a> with you name, contact information, and the item number on which you wish to comment. Upon successful submission, you will receive an email with further instructions on how to connect to the meeting.

In compliance with the American with Disability Act, if you require a disability-related modification or accommodation to participate in this meeting, please contact the City at least 48 hours prior to the meeting via <a href="mailto:cityclerk@cityofrh.net">cityclerk@cityofrh.net</a>. Staff will use their best effort to provide reasonable accommodations to provide as much accessibility as possible while also maintaining public safety.

## LAW ENFORCEMENT AGENDA ITEM 4A MEETING DATE: 05/13/2021









## PALOS VERDES PENINSULA REGIONAL CONTRACT LAW ENFORCEMENT MINUTES TO MEETING ON THURSDAY, FEBRUARY 11, 2021

#### I. CALL TO ORDER

A meeting of the Palos Verdes Peninsula Regional Law Enforcement was called to order by Committee Chair Pro Tem Alegria at 8:30 a.m. via Zoom.

#### II. ROLL CALL

PRESENT: Rancho Palos Verdes

Eric Alegria, Mayor

David Bradley, Mayor Pro Tem

Rolling Hills Estates
Steve Zuckerman, Mayor

Velveth Schmitz, Councilmember

**Rolling Hills** 

Bea Dieringer, Mayor

Patrick Wilson, Councilmember

ALSO PRESENT: Rancho Palos Verdes

Ara Mihranian, City Manager

Karina Bañales, Deputy City Manager

Jesse Villalpando, Emergency Services Coordinator

McKenzie Bright, Administrative Analyst

**Rolling Hills Estates** 

Greg Grammer, City Manager

Alexa Davis, Assistant City Manager Jessica Slawson, Administrative Analyst

**Rolling Hills** 

Elaine Jeng, City Manager

**Palos Verdes Estates** 

Laura Guglielmo, City Manager Tony Best, Acting Police Chief

Marcelle Herrera, Community Relations Officer

**Los Angeles County Sheriff's Department** 

Captain James Powers, Lomita Sheriff's Station

**Palos Verdes Peninsula Unified School District** 

Brenna Terrones, Assistant Superintendent of Admin Services

Linda Reid. Member of Board of Education

#### III. PUBLIC COMMENT

None.

#### IV. APPROVAL OF MINUTES

#### A. MINUTES OF NOVEMBER 12, 2020

Member Dieringer moved to approve the minutes. Chair Alegria seconded the motion. The motion passed.

**AYES:** Chair Alegria, Members: Bradley, Zuckerman, Schmitz, Dieringer, and Wilson.

NOES: None

#### V. COMMITTEE REORGANIZATION

Chair Alegria thanked the committee for the opportunity to serve and nominated Member Dieringer as Chair and Member Wilson as Vice Chair. Member Zuckerman seconded the nominations.

**AYES:** Chair Alegria, Members: Bradley, Zuckerman, Schmitz, Dieringer, and Wilson.

**NOES:** None

Chair Dieringer thanked Member Alegria for his service.

#### VI. OLD BUSINESS

#### A. PVPUSD SRO UPDATE (VERBAL REPORT)

PVPUSD Board of Education Member Linda Reid reported that the Board and Superintendent Alex Cherniss decided to fund the SROs for the current school year. No contribution is needed from the cities. She cited the lack of students at secondary schools as the reason for the decision. Board Member Reid also reported that the SROs are staffed at the high schools.

Board Member Reid thanked Mayor Alegria for advocating vaccination for the teachers.

Chair Dieringer inquired the timeframe to have students back on campus.

Board Member Reid responded that K-2 elementary school students were brought back to campus and grades 3-5 were ramping up to return. The case rate requirement was 7 per 100,000 but this threshold could change. Because of the ever changing requirements, Board Member Reid said it is impossible to know the timeframe for students to return to school.

#### **B. FLOCK SAFETY CAMERA UPDATE (VERBAL REPORT)**

Analyst Bright reported that RPV commenced the Flock Safety Camera grant program on September 30, 2020. To date, six HOAs have purchased ten cameras with the \$10,000 grant and installation of the cameras was anticipated in March 2021. On January 19, 2021, RPV City Council allocated an additional \$10,000 for the grant program.

Member Alegria expressed the community's concerns with the permitting process and the lack of communication from Flock. Member Alegria noted that if Flock's lack of engagement was causing delays to the deployment of cameras, the City needs hold Flock accountable to perform.

#### VII. NEW BUSINESS

#### A. PENINSULA PUBLIC SAFETY COLLABORATION

Analyst Bright reported that at the November 12, 2021 meeting, the Committee directed staff to inquire PVE's interest in joining the Peninsula Public Safety Committee. The scope of the Peninsula Public Safety Committee would include regional emergency preparedness and regional public safety matters such as disaster training, crime trends and crime response plans. On December 22, 2020, PVE City Council voted to participate in the Peninsula Public Safety Committee. The membership of the Regional Law Committee would include RPV, RHE and RH and the committee would oversee the joint law enforcement contract with the Los Angeles County Sheriff's Department. Analyst Bright recommended to the Committee to rename the Peninsula Regional Emergency Committee to Peninsula Public Safety Committee and formally invite PVE to the committee. Analyst Bright also recommended to rename the Peninsula Regional Law Committee to the Peninsula Regional Contract Law Committee.

Member Alegria noted that in the last few years, from his perspective, he observed increasing levels of engagement from PVE in regional matters. Member Alegria thanked members from PVE for their partnership and participation in the committee.

Member Schmitz commented that in the last year during the pandemic, the collaboration and partnership of the Peninsula cities resulted in effective performance from providers. She expressed support for the proposed committees.

Member Wilson inquired if the duration to the committee meetings need adjustment if the recommended actions were approved by the Committee.

Chair Dieringer confirmed with staff that if the recommended actions were approved by the Committee, the Regional Contract Law Committee meetings would be held immediately after the Public Safety Committee meetings.

City Manager Mihranian added that on the agenda for the Regional Law Committee, a note is added to inform the public that the meeting shall follow immediately after the Emergency Preparedness Committee meeting.

Member Alegria moved to create the Public Safety Committee comprising of RPV, RHE, RH, and PVE and to create the Regional Contract Law Committee comprising of RPV, RHE, and RH. Member Wilson seconded the motion. The motion passed.

**AYES:** Chair Alegria, Members: Bradley, Zuckerman, Schmitz, Dieringer, and Wilson.

NOES: None

#### B. QUARTERLY LAW ENFORCEMENT, TRAFFIC, AND COMMUNITY OUTREACH REPORT

Captain Powers presented statistics for the last guarter of 2020.

Member Wilson inquired about the remaining time on the supplemental traffic enforcement contract for Rolling Hills and if the Sheriff's Department will catch up and use the available time for the remainder of the year. Member Wilson requested traffic enforcement on Crest Road.

Chair Dieringer echoed Member Wilson's request for traffic enforcement on Crest Road. Chair Dieringer also inquired about a traffic collision where an airbag deployed. She asked if the driver was cited.

Captain Powers said he will follow up on the remaining time on the supplemental traffic enforcement contract and focus on Crest Road. Captain Powers did not know if the driver was cited in the referenced collision. Captain Powers reported that the collision was reported after the incident occurred. The Sheriff's Department would need to place the driver behind the wheel at the time of the incident and show impairment to cite the driver. Captain Powers noted that it is possible for a citation to be mailed later.

Chair Dieringer recognized Member Zuckerman and Bradley's time constraints and asked for their comments and questions on this item.

Member Bradley inquired on the statistics presented by Captain Powers and if he can show them geographically to identify hot spots. Member Bradley noted that RPV has speeding issues on the switch back and on the north side of the City, similar to a chronic location like Crest Road in Rolling Hills. It would be helpful to communicate with the community that the Sheriff's Department is deploying resources at targeted areas using a mapping system. Member Bradley requested Captains Powers to present statistics geographically at next committee meeting.

Captain Powers responded that the Sheriff's Department does have a mapping system tracking statistics to identify hot spots. Statistics on traffic enforcement are not tracked geographically. He will work on presenting statistics geographically at the next meeting. Captain Powers said that community feedback is most helpful in identifying problematic areas.

Member Schmitz asked Captain Powers the method to provide community feedback.

Captain Powers responded that the community should report observations directly to the station.

Discussions ensued on using neighborhood watch, and social media to educate the community that suspicious activities should be reported directly the Sheriff's Department.

Chair Dieringer inquired about upcoming town hall meetings.

Captain Powers said that he will follow up and schedule a town hall meeting.

Member Bradley inquired on analysis on identity theft cases due to increased deliveries because of lock downs.

Captain Powers responded that no analytics have been performed because there headquarter detective unit deals with fraud. Captain Powers recommended not to pay bills via mail with payment checks. The checks are susceptible to be taken. Captain Powers mentioned in Rolling Hills, there were two incidents of mail placed in the wrong mailbox but these incidents were recorded as theft.

Chair Dieringer added that identity theft would be a great topic for a town hall meeting.

Chair Dieringer inquired about a video of a homeless individual associated with the arson incident in Rolling Hills.

Captain Powers responded that video was not clear and difficult to determine but could have been a homeless individual lighting a fire to keep warm. The video showed a quick flash and the fire ignited.

Member Wilson asked for the reason that the misplaced mail incidents were recorded as crimes. Member Wilson also inquired about the miscellaneous felony.

Captain Powers responded that the investigator wanted to err on the side of caution and designated the incidents as crimes. Captain Powers reported the miscellaneous felony had to do with a husband and wife recording each other.

#### C. QUARTERLY MCCORMICK AMBULANCE RESPONSE TIME REPORT

Analyst Bright reported that McCormick Ambulance representative Daniel Perez could not attend the meeting but he provided a report for the committee. Mr. Perez reported that in December 2020 and January 2021, response time was impacted by the long wait time at the hospitals, between 17 and 18 hours. Additional ambulances were deployed in the Southbay by mutual aid with services coming from Calabasas and Hollywood. Response time was also impacted by staff absences due to COVID-19 infection. Staffing conditions improved in February 2021 with staff receiving second round of vaccination.

As of January 30, 2021, there were no COVID-19 cases among the staff population. Mr. Perez reported that he observed improvements on wait time at the hospital and the availability of McCormick staff.

#### VIII. OTHER MATTERS FROM REGIONAL CONTRACT LAW COMMITTEE MEMBERS

None.

#### IX. ADJOURNMENT

There being no further business before the Palos Verdes Peninsula Regional Contract Law Committee, Chair Dieringer adjourned the meeting at 9:30 a.m. The next meeting is scheduled to be held on Thursday, May 13, 2020, beginning at 7:30 a.m.

	Respectfully submitted,
	Elaine Jeng, P.E. City Manager/Acting City Clerk City of Rolling Hills
Approved,	
Bea Dieringer Chair and Mayor, City of Rolling Hills	







#### REGIONAL CONTRACT LAW Agenda Item No. 6-A Meeting Date: 5-13-21

#### **MEMORANDUM**

TO: REGIONAL CONTRACT LAW COMMITTEE

FROM: CITY MANAGERS

DATE: MAY 13, 2021

SUBJECT: POLICY TO FUND THE PURCHASE OF

SUPPLEMENTAL SHERIFF EQUIPMENT

PREPARED BY: McKenzie Bright, Rancho Palos Verdes Administrative Analyst

#### **RECOMMENDATIONS**

- 1) Review the draft Purchasing Policy for Funding Supplemental Sheriff's Department Equipment that memorializes a formal process for the Lomita Sheriff's Station to request, and for the Committee to review, funding the purchase of supplemental equipment not covered as contracted goods or services.
- 2) If acceptable, adopt the Purchasing Policy for Funding Supplemental Sheriff's Department Equipment

#### **BACKGROUND AND DISCUSSION**

At the August 13, 2020 Regional Contract Law Committee<sup>1</sup> (RCLC) meeting, the Committee directed staff to review the Sheriff's contract related to purchases of supplemental equipment.

The Sheriff's contract does not provide direction on the purchase of all supplemental equipment. Certain items are listed on the Master Rate Sheet, such as additional

<sup>&</sup>lt;sup>1</sup> At the time, known as the Regional Law Enforcement Committee (RLEC).

vehicles and ALPR systems, but does not include items such as LIDAR equipment, that the Committee was requested to approve at the August 13, 2020 meeting.

When certain essential equipment is not provided to the Lomita Station by the County or by grant funds, the contract cities are requested to consider covering the financial cost of such items if warranted.

At the August 13, 2020 meeting, the RCLC approved the purchase of five LIDAR guns for a total budget of \$11,534. Once the purchase was completed and the invoice was received, the actual total cost of the purchase totaled \$12,974.51 - \$1,322.65 greater than the approved amount. This discrepancy was due to taxes and fees not being calculated in the quoted request, and an additional expenditure of \$241 for equipment to mount a newly purchased LIDAR unit.

To ensure that the RCLC is presented with complete information in order to make the decision to purchase supplemental equipment in the future, Staff has prepared a Purchasing Policy for the RCLC's consideration, which will:

- Require the Sheriff's Department to provide detailed information on the requested item including full cost information and a description of the need for the item.
- 2. Require the Sheriff's Department to present the request in advance of purchasing the item(s).
- 3. Require RCLC approval prior to making a purchase.
- 4. Codify that requests will be evaluated at regularly scheduled RCLC meetings.
- 5. Codify the billing and existing cost formula between the three cities.
- 6. Maintain the Sheriff's Department's responsibility to ensure delivery and equipment meets all necessary standards.
- 7. Authorize the City Managers to approve purchases for less than \$3,000.

Requests that are below \$3,000 are proposed to be considered by the City Managers rather than the RCLC. This policy is in line with existing practices.

#### CONCLUSION

It is recommended that the RCLC review and provide direction on the draft Purchasing Policy for Funding Supplemental Sheriff Equipment, and if acceptable, adopt the Policy.

#### REGIONAL CONTRACT LAW COMMITTEE POLICY

#### **DATE ADOPTED:**

**SUBJECT:** Purchasing Policy for Supplemental Sheriff Equipment

#### POLICY:

The Regional Contract Law Committee (RCLC, "Committee") desires to memorialize a purchasing policy for the Lomita Station Sheriff's Department (Department) to purchase equipment supplemental to the regional law enforcement services contract. Therefore, the RCLC has established this policy for the consideration of purchasing requests made by the Sheriff's Department.

Whereby the Sheriff's Department seeks funding to purchase supplemental equipment from the cities represented by the RCLC (Rancho Palos Verdes, Rolling Hills, and Rolling Hills Estates), the following details the process by which the Department may seek approval for proposed purchases and the Cities may disburse funds:

- 1. For purposes of this policy, the Sheriff's Department must submit a quote, comprising full cost information to the RCLC in order for the Committee to review and potentially approve. A completed quote must include:
  - 1.1. the vendor's description of the item(s),
  - 1.2. unit cost of the item(s),
  - 1.3. total cost including all relevant taxes and fees, and
  - 1.4. a narrative description of the need for and/or use of the item(s).
- 2. The Sheriff's Department may solicit quotes at its discretion, according to internal procurement practices, and shall present its purchase request to the RCLC in advance of purchasing the item(s).
- 3. Purchases will only be allowed for the approved amount. If the purchase amount changes, the RCLC must be informed before the purchase occurs. Any purchases made prior to RCLC approval are subject to the RCLC's ultimate decision of providing funding for the item(s). The RCLC shall not be held financially responsible for item(s) purchased prior to the RCLC's consent.
- 4. The RCLC shall review all requested equipment expenditures at the regularly scheduled Committee meetings. The Sheriff's Department may request an item be placed on the agenda no less than two weeks in advance of the meeting.

- 5. Should the expenditure(s) be approved by the RCLC, invoices shall be billed to the City of Rancho Palos Verdes (30940 Hawthorne Blvd., Rancho Palos Verdes CA 90275). Rancho Palos Verdes shall invoice Rolling Hills and Rolling Hills Estates for their portion of the amount as follows: Rancho Palos Verdes (68%); Rolling Hills Estates (28%); and Rolling Hills (4%).
- 6. It remains the responsibility of the Sheriff's Department to ensure timely delivery of equipment, full working order of the equipment, and timely delivery of invoices to the City of Rancho Palos Verdes.
- 7. If the total cost of the purchase is less than \$3,000 the City Managers from the three cities may authorize the expenditure without a vote by the RCLC.

#### **BACKGROUND:**

The RCLC occasionally is asked to approve supplemental expenditures for the Lomita Sheriff's Station, in addition to its contracted budget. Without County or grant funds, it is the responsibility of the RCLC, and the three cities, to evaluate and fund the supplemental equipment purchases conducted by the Lomita Sheriff's Station.

## LAW ENFORCEMENT AGENDA ITEM 6B MEETING DATE: 05/13/2021







# PENINSULA REGION 1ST QUARTER LAW ENFORCEMENT UPDATE 2021

## PRESENTED BY CAPTAIN JAMES C. POWERS LOMITA STATION









## **TRAFFIC**











## RANCHO PALOS VERDES **Traffic Stats**

2019 2021 2020

	Jan	Feb	Mar	Average	Jan	Feb	Mar	Average	Jan	Feb	Mar	Average
Total Collisions	14	14	20	16	22	16	9	16	11	12	15	13
Injury Collisions	3	5	7	5	6	6	2	5	4	4	11	6
Enforcement Index	26	16	10	18	23	32	75	43	26	36	10	24
Hazardous Cites	77	78	68	74	138	186	149	158	100	144	110	118
Non-Haz Cites	35	36	38	36	41	39	30	37	16	25	25	22
Parking Cites	49	68	139	85	102	20	19	47	18	21	4	26
DUI Arrests	2	1	0	1	2	3	1	2	2	1	1	1
DUI Collisions	1	1	0	1	1	1	1	1	1	1	0	1
Fatal Collisions	0	0	0	0	0	0	0	0	0	0	0	0

<sup>\*</sup>Traffic Enforcement Index: Haz.Cites + DUI Arrests / Fatal + Injury Collisions (20:1)

## ROLLING HILLS ESTATES Traffic Stats



2019 2020 2021

	Jan	Feb	Mar	Average	Jan	Feb	Mar	Average	Jan	Feb	Mar	Average
Total Collisions	16	9	13	13	12	16	6	11	6	7	4	6
Injury Collisions	5	2	4	4	4	4	1	3	2	1	1	1
Enforcement Index	12	28	15	18	15	11	39	22	4	28	25	19
Hazardous Cites	62	54	57	58	58	45	39	37	7	28	25	20
Non-Haz Cites	13	4	16	11	16	17	9	14	4	5	10	22
Parking Cites	6	21	20	16	29	10	5	15	0	2	0	1
DUI Arrests	0	1	2	1	1	0	0	1	1	0	0	1
DUI Collisions	0	0	1	1	1	0	0	1	0	0	0	0
Fatal Collisions	0	0	0	0	0	0	0	0	0	0	0	0

<sup>\*</sup>Traffic Enforcement Index: Haz.Cites + DUI Arrests / Fatal + Injury Collisions (20:1)



## ROLLING HILLS

#### **Traffic Stats**

2019 2020 2021

	Jan	Feb	Mar	Average	Jan	Feb	Mar	Average	Jan	Feb	Mar	Average
Total Collisions	0	0	1	1	1	0	1	1	0	0	0	0
Injury Collisions	0	0	0	0	0	0	0	0	0	0	0	0
Enforcement Index	0	0	0	0	0	0	0	0	0	0	0	0
Hazardous Cites	13	22	12	16	5	10	22	12	9	36	10	18
Non-Haz Cites	0	0	3	1	0	0	0	0	0	0	0	0
Parking Cites	0	0	0	0	0	0	0	0	0	0	0	0
DUI Arrests	0	0	0	0	0	0	0	0	0	0	0	0
DUI Collisions	0	0	0	0	0	0	0	0	0	0	0	0
Fatal Collisions	0	0	0	0	0	0	0	0	0	0	0	0

<sup>\*</sup>Traffic Enforcement Index: Haz.Cites + DUI Arrests / Fatal + Injury Collisions (20:1)



## PENINSULA REGION Totals

2019 2020 2021

	Jan	Feb	Mar	Average	Jan	Feb	Mar	Average	Jan	Feb	Mar	Average
Total Collisions	30	23	34	19	34	32	16	27	17	19	19	18
Injury Collisions	8	7	11	9	10	10	3	8	6	5	12	8
Enforcement Index	19	22	13	18	20	24	70	38	20	42	12	25
Hazardous Cites	152	154	137	148	201	241	210	217	116	208	145	156
Non-Haz Cites	48	40	57	48	57	56	39	51	20	30	35	28
Parking Cites	55	89	159	101	131	30	24	54	18	23	4	15
DUI Arrests	2	2	2	2	3	3	1	2	3	1	1	2
DUI Collisions	1	1	1	1	2	1	1	1	1	1	0	2
Fatal Collisions	0	0	0	0	0	0	0	0	0	0	0	0

<sup>\*</sup>Traffic Enforcement Index: Haz.Cites + DUI Arrests / Fatal + Injury Collisions (20:1)

## 2021 CRIME STATS 1st QUARTER

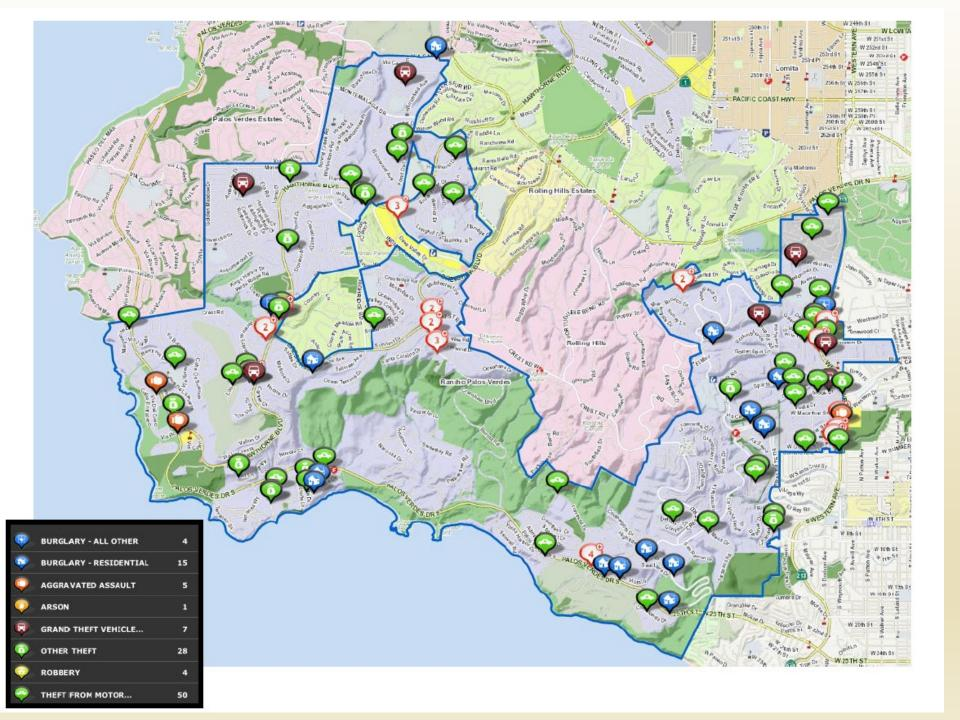
\* SHERIFF \* DO NOT CROSS \* CRIME SCENE \* DO NOT CROSS \* SHERIFF \*





## 2021 PART I – 1st QUARTER COMPARISON Rancho Palos Verdes

	2021	2020	2019	2018	2017
Homicide	0	0	0	0	0
Rape	2	1	0	2	1
Robbery	5	2	3	0	2
Aggravated Assault	4	6	2	3	4
Burglary, Residence	13	10	24	27	30
Burglary, Structure	2	1	1	9	10
Vehicle Burglary	22	11	10	20	28
Theft from Vehicle	11	13	8	28	27
Other Larceny / Theft	38	26	19	22	42
Grand Theft Auto	10	4	3	11	12
Arson	0	0	0	0	0
TOTAL	107	<b>74</b>	70	122	156





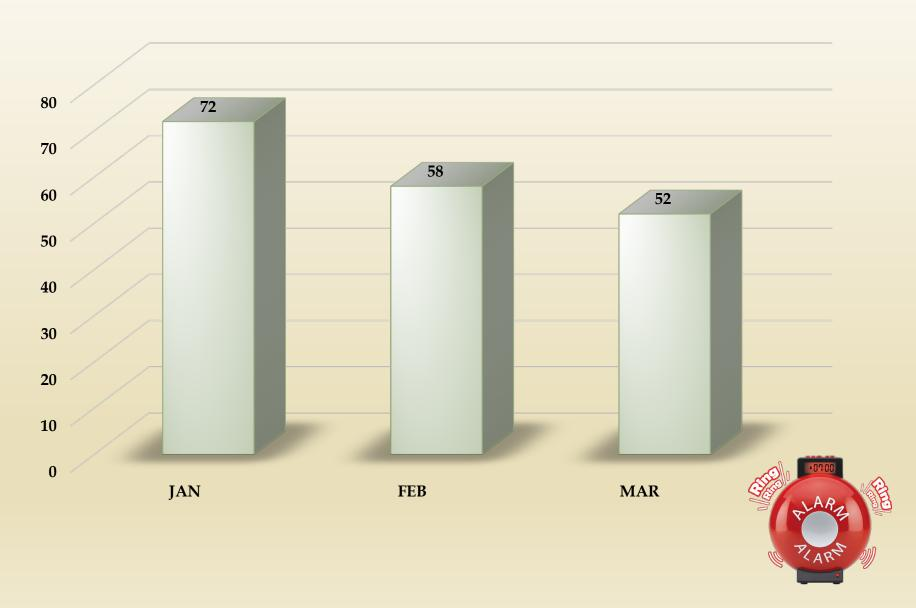
### PART II CRIME ACTIVITY COMPARISON Rancho Palos Verdes 1st Quarter

	2021	2020	2019	2018	2017
Forgery	3	7	5	9	13
Fraud/ID Theft	37	31	28	37	48
Sex Offense, Felony	3	1	0	3	0
Sex Offense, Misdemeanor	4	4	1	1	1
Non-Aggravated Assault	6	9	3	8	16
Weapon Laws	3	4	2	3	3
Offenses Against Family	1	1	0	1	2
Liquor Laws	0	0	0	0	0
Drunk-Alcohol/Drugs	1	4	1	1	3
Disorderly Conduct	1	3	0	2	2
Vagrancy	0	0	0	0	0
Gambling	0	0	0	0	0
Drunk Driving-Vehicle/Boat	3	6	3	0	5
Vandalism (Non-graffiti)	15	10	6	13	19
Vandalism (Graffiti)	1	0	0	1	0
Receiving Stolen Property	0	0	0	0	0
Federal Offenses w/o money	0	0	0	0	1
Federal Offenses w/ money	1	1	0	0	1
Felonies, Misc	3	1	6	9	3
Misdemeanors, Misc	6	7	4	5	5
TOTAL CRIME	88	89	59	93	122
ARRESTS					
Part I	19	14	6	10	21
Part II	38	71	58	61	117
TOTAL ARRESTS	57	85	64	71	138
Burglaries	2	5	2	4	10
GTA's	8	4	2	2	3
Narco	4	9	7	10	17



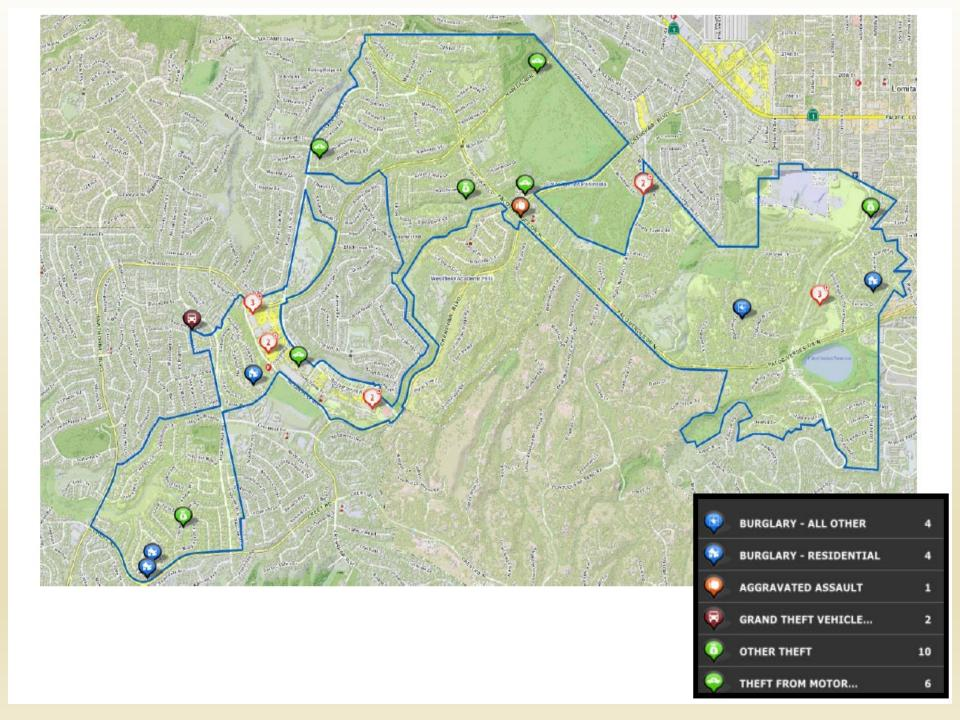
## **RANCHO PALOS VERDES**

#### **False Alarms**



## 2021 PART I – 1st QUARTER COMPARISON Rolling Hills Estates

	2021	2020	2019	2018	2017
Homicide	0	0	0	0	0
Rape	0	1	0	1	0
Robbery	0	0	1	0	0
Aggravated Assault	1	0	0	1	0
Burglary, Residence	4	4	5	1	4
Burglary, Structure	5	3	6	9	9
Vehicle Burglary	2	2	3	1	5
Theft from Vehicle	0	2	4	3	1
Other Larceny / Theft	15	14	9	7	25
Grand Theft Auto	1	1	0	1	1
Arson	0	0	0	0	0
TOTAL	28	27	28	24	45



## PART II CRIME ACTIVITY COMPARISON

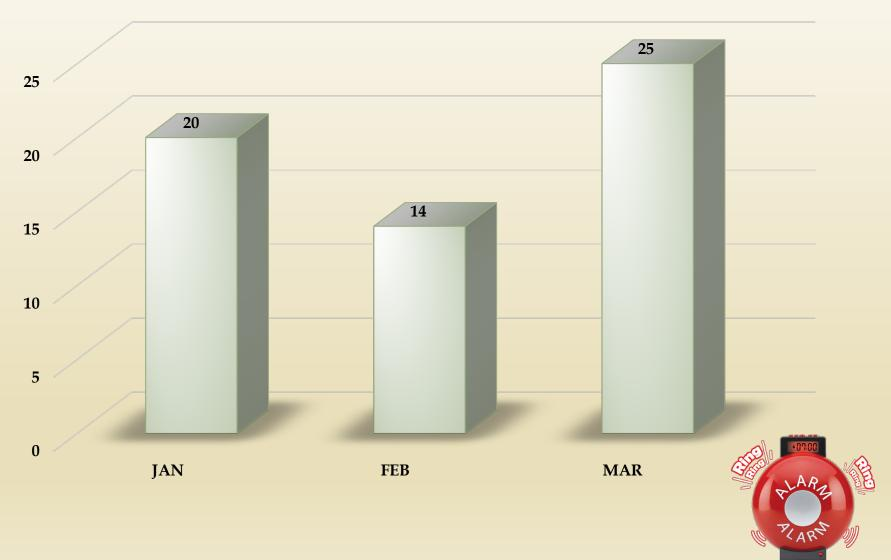
Rolling Hills Estates 1st Quarter

	2021	2020	2019	2018	2017
Forgery	0	3	3	2	3
Fraud/ID Theft	15	13	8	12	4
Sex Offense, Felony	1	0	0	1	1
Sex Offense, Misdemeanor	2	0	2	0	0
Non-Aggravated Assault	2	3	5	3	4
Weapon Laws	1	1	0	2	0
Offenses Against Family	1	0	0	0	0
Liquor Laws	0	0	0	0	0
Drunk-Alcohol/Drugs	1	0	0	0	3
Disorderly Conduct	0	0	1	1	0
Vagrancy	0	0	0	0	0
Gambling	0	0	0	0	0
Drunk Driving-Vehicle/Boat	1	1	3	1	2
Vandalism (Non-graffiti)	3	3	2	7	6
Vandalism (Graffiti)	1	0	0	0	0
Receiving Stolen Property	0	0	0	0	0
Federal Offenses w/o money	0	0	0	0	0
Federal Offenses w/ money	0	0	0	2	0
Felonies, Misc	2	0	1	0	0
Misdemeanors, Misc	3	1	2	2	1
TOTAL CRIME	33	25	27	33	24
ARRESTS					
Part I	3	1	5	9	7
Part II	14	17	17	27	33
TOTAL ARRESTS	17	18	22	36	40
Burglaries	1	0	0	2	2
GTA's	1	1	0	2	3
Narco	3	0	0	7	3

### **ROLLING HILLS ESTATES**

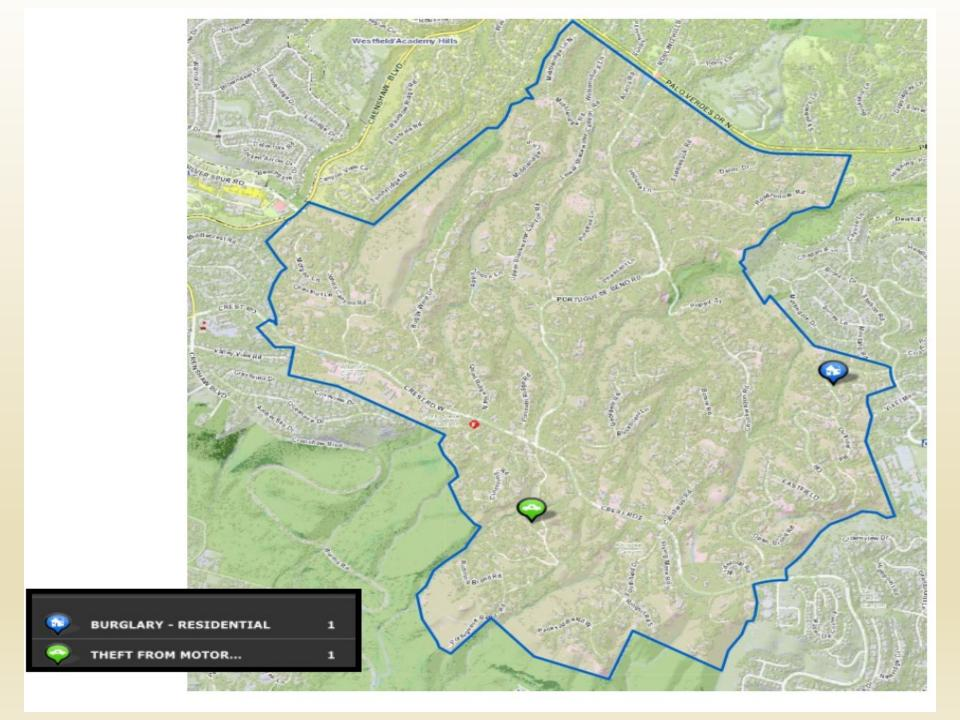






## 2021 PART I – 1st QUARTER COMPARISON Rolling Hills

	2021	2020	2019	2018	2017
Homicide	0	0	0	0	0
Rape	0	0	0	0	0
Robbery	0	0	0	0	0
Aggravated Assault	0	0	0	0	0
Burglary, Residence	1	1	4	0	0
Burglary, Structure	0	0	0	0	0
Vehicle Burglary	0	0	0	0	0
Theft from Vehicle	1	0	0	0	0
Other Larceny / Theft	0	0	1	0	2
Grand Theft Auto	0	0	0	0	0
Arson	0	0	0	0	0
TOTAL	2	1	5	0	2



## Part II Crime Activity Comparison Rolling Hills 1st Quarter



	~									
	2021	2020	2019	2018	2017					
Forgery	1	0	1	0	0					
Fraud/ID Theft	1	5	0	1	1					
Sex Offense, Felony	0	0	0	0	0					
Sex Offense, Misdemeanor	0	0	0	0	0					
Non-Aggravated Assault	1	0	1	0	1					
Weapon Laws	0	0	0	0	0					
Offenses Against Family	0	0	0	0	0					
Liquor Laws	0	0	0	0	0					
Drunk-Alcohol/Drugs	0	0	0	0	0					
Disorderly Conduct	0	0	0	0	0					
Vagrancy	0	0	0	0	0					
Gambling	0	0	0	0	0					
Drunk Driving-Vehicle/Boat	0	0	0	0	0					
Vandalism (Non-graffiti)	0	0	0	0	1					
Vandalism (Graffiti)	0	0	0	0	0					
Receiving Stolen Property	0	0	0	0	0					
Federal Offenses w/o money	0	0	0	0	0					
Federal Offenses w/ money	0	0	0	0	0					
Felonies, Misc	0	0	0	0	0					
Misdemeanors, Misc	0	0	0	0	0					
TOTAL CRIME	3	5	2	1	3					
ARRESTS										
Part I	0	1	2	0	1					
Part II	0	0	1	0	1					
TOTAL ARRESTS	0	1	3	0	2					
Burglaries	0	1	1	0	0					
GTA's	0	0	0	0	0					
Narco	0	0	1	0	0					

## ROLLING HILLS False Alarms





## RESPONSE TIMES

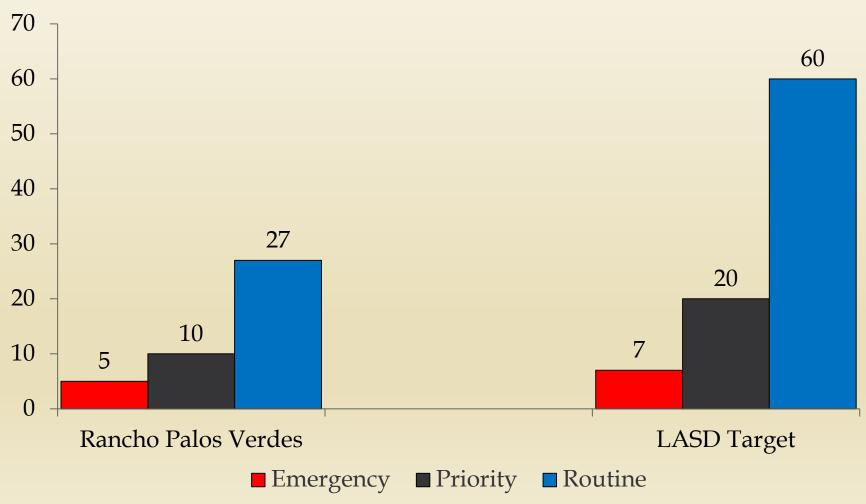




#### Rancho Palos Verdes

**1ST Quarter Average Response Times** 





						RESP TIME	
DATE	LOCATION	TYPE OF CALL	ENTRY	ENROUTE	ARRIVAL	MIN	TAG
01/01	COLT RD	TRAFFIC ACCIDENT	1443	1444	1448	5	52
01/01	WESTERN AV	TRASH FIRE	1711	1712	1713	2	60
01/02	SUMMERLAND/WESTERN	TRAFFIC ACCIDENT	1537	1540	1542	5	60
01/03	PV DR W/VIA LORADO	TRAFFIC ACCIDENT	1654	1655	1657	3	53
01/04	HAWTHORNE BL/PV DR W	VERBAL DISTURBANCE	1848	1850	1853	5	74
01/05	PV DR EAST	POSS BURG TO RESD	0449	0449	0451	2	5
01/06	WESTERN AV	MEDICAL RESCUE	1114	1115	1116	2	24
01/07	GRAYSLAKE RD	MEDICAL RESCUE	0401	0402	0406	5	6
01/07	VALLEY VIEW RD	MEDICAL RESCUE	1037	1039	1039	2	29
01/07	SEAGATE DR	FIRE ALARM	2324	2343	2349	1	99
01/08	ELLA RD	MEDICAL RESCUE	0207	0208	0214	7	7
01/09	WESTERN AV	SUSPICIOUS PERSON	1309	1309	1309	0	31
01/12	HAWTHORNE BL/PV DR W	PERSON DOWN	1629	1632	1639	7	54
01/14	HEADLAND DR	FIRE	1048	1049	1051	3	22
01/15	PENINSULA VERDE DR	MEDICAL RESCUE	0027	0028	0030	3	1
01/15	DIAMONTE LN/PV DR E	TRAFFIC ACCIDENT	1717	1718	1720	3	76
01/15	TRUDIE DR	MEDICAL RESCUE	1809	1811	1814	5	79
01/15	SPRINGCREEK RD	FAMILY DISTURBANCE	1940	1942	0943	3	87
01/18	ENROSE AV	POSS BURG TO RESD	0054	0054	0056	2	8
01/18	CORAL RIDGE RD	POSS BURG TO RESD	1353	1355	1356	3	55
01/19	VIA RIVERA	MEDICAL RESCUE	0002	0004	0009	7	1
01/19	PV DR EAST	TREE FIRE	1649	1651	1652	3	84
01/20	NARCISSA DR/PV DR S	TRAFFIC ACCIDENT	0128	0128	0137	9	1
01/22	CORAL RIDGE RD	MEDICAL RESCUE	0839	0843	0843	4	25
01/24	RAVENSPUR DR	FAMILY DISTURBANCE	0430	0432	0432	2	9
01/25	SEACLIFF DR	BURG TO RESD	1945	1945	1949	4	80
01/26	VIA DEL MAR	MEDICAL RESCUE	1757	1758	1800	3	65
01/26	VISTA MESA DR	PANIC ALARM	2310	2311	2315	5	91

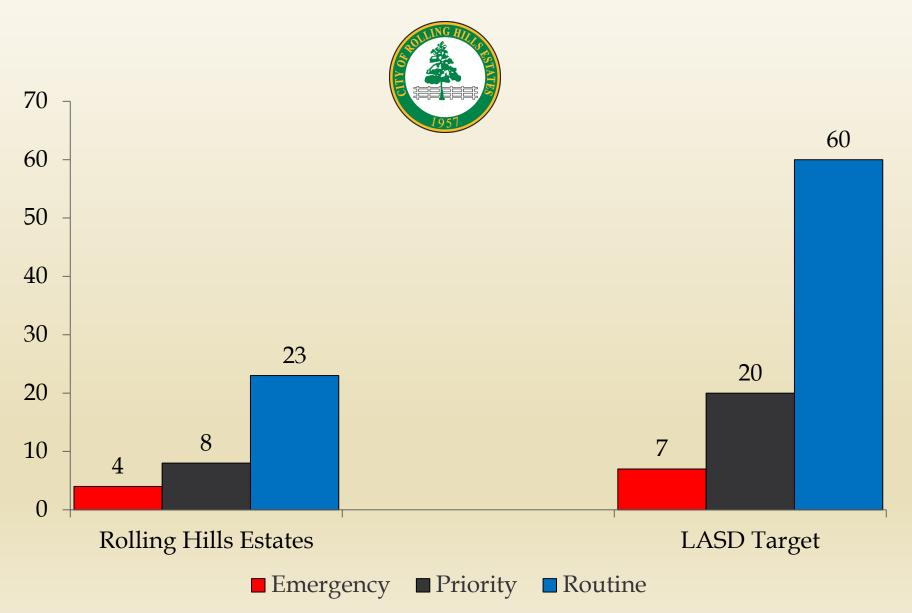
DATE	LOCATION	TYPE OF CALL	ENTRY	ENROUTE	ARRIVAL	RESP TIME MIN	TAG
01/27	AVENIDA APRENDA	MEDICAL RESCUE	0846	0846	0849	3	22
01/27	WESTERN AV	MEDICAL RESCUE	1512	1512	1517	5	48
01/28	BERNICE DR	MEDICAL RESCUE	1524	1529	1529	5	61
01/28	GOLDEN MEADOW DR	VEHICLE FIRE	2008	2008	2008	0	72
01/30	CREST RD	MEDICAL RESCUE	1457	1458	0506	9	43
01/30	WARRIOR DR	MEDICAL RESCUE	1823	1824	1826	3	64
02/02	NORTHBAY RD	MEDICAL RESCUE	1300	1301	1306	6	56
02/03	VIA LA CRESTA	MEDICAL RESCUE	0830	0831	0834	4	28
02/03	CROWNVIEW DR	POSS BURG TO RESD	1044	1045	1049	5	38
02/03	SWEETBAY RD	MEDICAL RESCUE	1910	1916	1916	6	81
02/03	PASEO DE LAZ LUZ	DOMESTIC DISTURBANCE	2151	2153	2157	6	103
02/04	WESTERN AV	POSS BURG TO VEH	0121	0122	0123	2	8
02/06	RUE LANGLOIS	POSS BURG SUSPECT	1126	1127	1130	4	35
02/08	AVENIDA APRENDA/WESTERN	TRAFFIC ACCIDENT	0649	0950	0650	1	9
02/08	RAVENSPUR DR	MEDICAL RESCUE	0658	0700	0704	6	10
02/10	IRONWOOD ST	MISSING PERSON	1702	1702	1712	2	91
02/10	SANTA RENA DR	MEDICAL RESCUE	1816	1817	1821	5	98
02/12	LA ROTUNDA DR	MEDICAL RESCUE	0748	0750	0751	3	31
02/12	GANADO DR/PV DR E	TRAFFIC ACCIDENT	2234	2234	2240	6	128
02/13	BEACHVIEW DR	MEDICAL RESCUE	0914	0936	0941	8	36
02/16	SWEETBAY RD	FAMILY DISTURBANCE	2050	2052	2052	2	93
02/16	PV DR EAST	MEDICAL RESCUE	2140	2142	2144	4	95
02/18	TRUMP NATIONAL DR	CHK AREA/SUSPICIOUS CIRCS	2044	2046	2049	5	83
02/23	TOSCANINI DR	TRAFFIC ACCIDENT	1212	1214	1218	6	47
02/23	PV DR EAST	MEDICAL RESCUE	1929	1930	1934	5	91
02/23	CALZADA DR	MEDICAL RESCUE	2203	2204	2207	4	105
02/27	SUNNYSIDE RIDGE RD	MEDICAL RESCUE	0517	0518	0521	4	12

DATE	LOCATION	TYPE OF CALL	ENTRY	ENROUTE	ARRIVAL	RESP TIME MIN	TAG
02/27	AVENIDA ELEGANTE	MEDICAL RESCUE	1820	1822	1826	6	93
02/27	PV DR S/SEA COVE DR	TRAFFIC ACCIDENT	1918	1920	1922	4	97
03/02	CRENSHAW BL/VALLEY VIEW	TRAFFIC ACCIDENT	0719	0723	0728	9	23
03/02	ROCKINGHORSE RD	BURG TO RESD	1846	1847	1851	5	88
03/02	HAWTHORNE/VERDE RIDGE	TRAFFIC ACCIDENT	1946	1947	1948	2	91
03/03	LA ROTUNDA DR	MEDICAL RESCUE	2158	2159	2205	7	111
03/04	TOSCANINI DR	FAMILY DISTURBANCE	1320	1326	1328	8	66
03/05	CRENSHAW BL/CRESTRIDGE	MEDICAL RESCUE	0220	0221	0225	5	5
03/05	ENROSE AV	MEDICAL RESCUE	1013	1014	1018	5	48
03/06	LA VISTA VERDE	MEDICAL RESCUE	1845	1846	1850	5	80
03/10	HAWTHORNE BL	MEDICAL RESCUE	0637	0638	0642	5	24
03/10	HAWTHORNE/SAN NICOLAS	TRAFFIC ACCIDENT	1546	1554	1554	8	112
03/10	CREST RD	TRAFFIC ACCIDENT	1708	1709	1715	7	117
03/12	PV DR SOUTH	TRAFFIC ACCIDENT	1434	1447	1455	13	74
03/18	VISTA PACIFICA	FIRE	0148	0151	0157	9	9
03/18	MONERO DR	MEDICAL RESCUE	1934	1935	1937	3	118
03/20	TRUDIE DR	MEDICAL RESCUE	0915	0915	0918	3	24
03/21	BASSWOOD AV	MEDICAL RESCUE	2301	2302	2306	5	109
03/22	ELKRIDGE DR	MEDICAL RESCUE	1152	1153	1155	3	66
03/22	SEA BREEZE AV	BURG TO RESD	1857	1902	1904	7	117
03/23	HAWTHORNE BL/PV DR W	POSS BURG TO BUSN	0425	0427	0431	6	9
03/23	PV DR E/VIA EL MIRO	MEDICAL RESCUE	0451	0452	0457	6	10
03/24	REDONDELA DR	MEDICAL RESCUE	1131	1133	1138	7	55
03/25	CAYUSE LN	POSS BURG TO RESD	2301	2306	2308	7	140
03/26	PV DR EAST	POSS BURG TO RESD	0027	0029	0033	6	2
03/26	PV DR E/VIA FRASCATI	TRAFFIC ACCIDENT	1135	1136	1141	6	49
03/26	TARRASA DR	MEDICAL RESCUE	2259	2301	2302	3	142

DATE	LOCATION	TYPE OF CALL	ENTRY	ENROUTE	ARRIVAL	RESP TIME MIN	TAG
03/27	ARROWROOT LN	FAMILY DISTURBANCE	2330	2331	2333	3	109
03/28	SANTA BARBARA DR	MEDICAL RESCUE	1553	1557	1558	5	50
03/28	ROCKHURST LN	FIRE	1715	1716	1718	3	59
03/29	HIGHRIDGE RD	MEDICAL RESCUE	2144	2145	2150	6	120
03/30	MONERO DR	SUSPICIOUS PERSON	1126	1126	1128	2	34
,							

#### **ROLLING HILLS ESTATES**

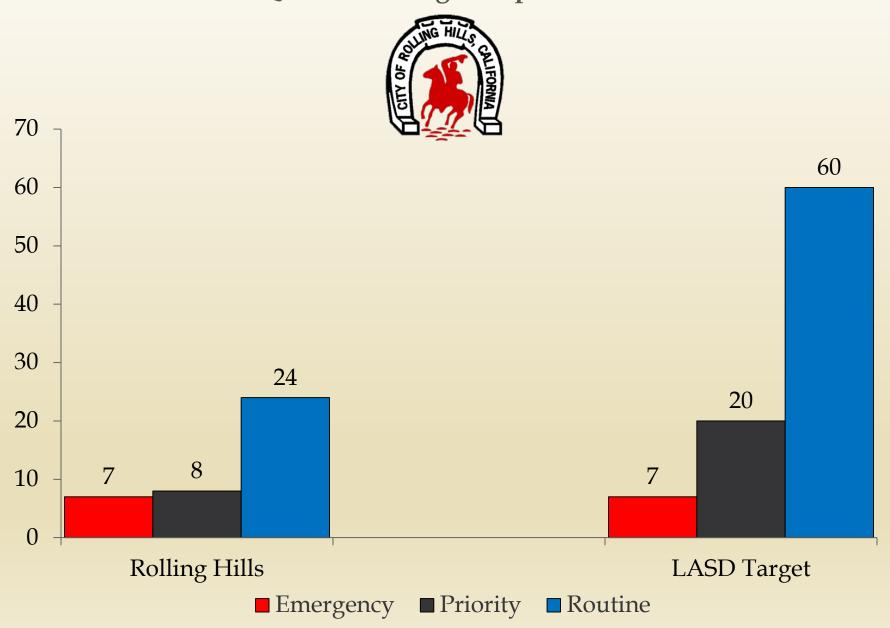
1st Quarter Average Response Times



# ROLLING HILLS ESTATES EMERGENT CALL RESPONSE 1st Quarter 2021

						RESP TIME	
DATE	LOCATION	TYPE OF CALL	ENTRY	ENROUTE	ARRIVAL	MIN	TAG
01/13	ROCKBLUFF DR	PERSON DOWN	0653	0654	0702	9	14
01/14	SYCAMORE LN	TRAFFIC ACCIDENT	1350	1350	1400	10	35
01/17	BRANDING IRON/PV DR N	TRAFFIC ACCIDENT	1602	1603	1603	1	86
01/19	CARRIAGE DR	FIRE	1501	1501	1503	2	71
01/21	CRENSHAW BL/PV DR N	ASSAULT	1305	1306	1306	1	68
01/23	CHANDLER RANCH RD	BURG TO BUSN	0142	0143	0147	5	2
01/29	PV DR NORTH	TRESPASSING	0107	0108	0112	5	3
01/29	HAWTHORNE BL	TRAFFIC ACCIDENT	1714	1716	1716	2	66
02/04	CONESTOGA DR/PV DR E	TRAFFIC ACCIDENT	1839	1841	1843	4	102
02/14	ASPEN WY	BURG TO RESD	0658	0700	0703	5	18
02/16	DEERHILL DR	FAMILY DISTURBANCE	1555	1557	1601	6	74
02/23	HAWTHORNE BL/PV DR N	TRAFFIC ACCIDENT	0712	0714	0716	4	22
02/25	BUCKSKIN LN	MEDICAL RESCUE	0825	0826	0830	5	23
03/04	MONTECILLO DR	SUSPICIOUS PERSON	0118	0121	0121	3	11
03/05	PV DR NORTH	POSS BURG TO RESD	1809	1812	1812	3	100
03/13	CARRIAGE DR	BRUSH FIRE	1805	1805	1809	4	80
03/27	PV DR EAST	BURG TO BUSN	0335	0336	0336	1	2
03/27	VIA DE LA VISTE	MEDICAL RESCUE	0704	0705	0706	2	11
03/31	SILVER SPUR RD	TRAFFIC ACCIDENT	1141	1142	1144	3	52

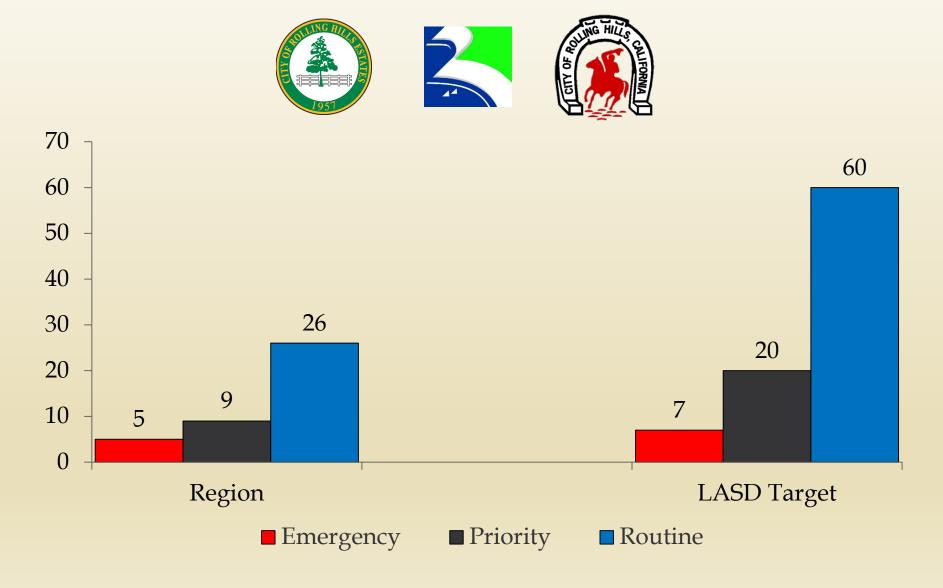
# ROLLING HILLS 1st Quarter Average Response Times



# ROLLING HILLS EMERGENT CALL RESPONSE 1st Quarter 2021

DATE	LOCATION	TYPE OF CALL	ENTRY	ENROUTE	ARRIVAL	RESP TIME MIN	TAG
02/07	WILLIAMSBURG LN	WIRES DOWN/FIRE	2225	2230	2230	5	87
03/04	EASTFIELD DR	MEDICAL RESCUE	1652	1656	1701	5	93

## PENINSULA REGION 1st Quarter Average Response Times











#### **SUPPLEMENTAL**

# LAW ENFORCEMENT AGENDA ITEM 6C MEETING DATE: 05/13/2021

## Rancho Palos Verdes January 2021

Run#	PU Address	Date	Call Start	Enroute	AtScene	Cancel	Transport	Destination	Available	Response	Notes
8,008	ABBOTTSWOOD DR	2021-01-20		20:29:47	20:38:07	00:00:00	20:59:34	21:09:09	21:57:54	00:09:01	multiple calls
733	MOUNT SHASTA DR	2021-01-02	16:58:47	16:59:30	17:08:02	00:00:00	17:20:25	17:31:43	18:03:48	00:09:15	multiple calls
2,434	VIA CAMBRON	2021-01-06	18:13:19	18:14:10	18:22:38	00:00:00	18:44:41	19:02:41	19:52:03	00:09:19	distance
	ELBERON ST	2021-01-10	12:16:21	12:17:53	12:25:44	00:00:00	12:47:24	13:05:24	15:29:37	00:09:23	multiple calls
11963	VIA EL MIRO	2021-01-31	15:37:37	15:39:21	15:47:03	00:00:00	16:05:03	16:15:47	16:52:02	00:09:26	multiple calls
3,170	BEACHVIEW DR	2021-01-08	15:31:22	15:31:57	15:40:51	16:13:23	00:00:00	00:00:00	00:00:00	00:09:29	distance
6,361	COLT RD	2021-01-16	15:01:53	15:02:47	15:11:27	00:00:00	15:21:42	15:41:07	16:28:20	00:09:34	distance
3677	TERRANEA WY	2021-01-09	19:43:19	19:44:54	19:53:15	00:00:00	20:13:28	20:36:19	21:13:58	00:09:56	distance
1169	ROCKINGHORSE RD	2021-01-03	16:02:25	16:02:46	16:12:37	16:31:59	00:00:00	00:00:00	00:00:00	00:10:12	multiple calls
6,285	NANTASKET DR	2021-01-16	11:41:26	11:42:27	11:51:40	11:57:57	00:00:00	00:00:00	00:00:00	00:10:14	distance
2,943	ELLA RD	2021-01-08	02:03:41	02:04:38	02:14:14	00:00:00	02:35:11	02:44:41	03:14:08	00:10:33	multiple calls
	BEAUVAIS RD	2021-01-19	23:38:17	23:40:49	23:48:56	00:00:00	00:08:30	00:21:25	00:44:42	00:10:39	distance
2624	W SUANA DRIVE	2021-01-07	08:53:07	08:53:55	09:04:01	00:00:00	09:13:56	09:17:36	09:42:58	00:10:54	distance
11,461	SEA COVE DR	2021-01-30	08:50:49	08:53:30	09:01:45	00:00:00	09:24:10	09:41:39	10:28:12	00:10:56	distance
4,043	VIA DEL CIELO	2021-01-10	19:13:12	19:17:14	19:24:10	19:50:55	00:00:00	00:00:00	00:00:00	00:10:58	distance
9734	S WESTERN AV	2021-01-25	17:28:45	17:31:55	17:39:44	00:00:00	17:51:47	18:00:16	19:02:24	00:10:59	multiple calls
2,139	RUE DE LA PIERRE	2021-01-06	03:27:28	03:29:42	03:38:31	00:00:00	03:58:43	04:15:40	04:32:10	00:11:03	distance
7,051	VIA LORADO	2021-01-18	10:02:48	10:05:04	10:14:01	00:00:00	10:33:46	10:44:29	11:13:28	00:11:13	distance
1090	HIGHMORE AV	2021-01-03	12:57:53	12:59:15	13:09:06	00:00:00	13:22:05	13:26:55	14:12:30	00:11:13	multiple calls
11104	MIRALESTE PLAZA	2021-01-29	10:24:50	10:25:36	10:36:06	00:00:00	10:45:48	11:00:57	12:15:46	00:11:16	multiple calls
7325	VIA RIVERA	2021-01-19	00:05:53	00:08:24	00:17:12	00:00:00	00:31:10	00:43:34	01:10:23	00:11:19	distance
7475	LIMETREE LN	2021-01-19	12:30:33	12:32:27	12:41:55	00:00:00	12:53:21	13:11:44	13:35:16	00:11:22	distance
7,119	PALOS VERDES DR W	2021-01-18	12:40:07	12:41:36	12:51:30	13:27:12	00:00:00	00:00:00	00:00:00	00:11:23	distance
993	W CRESTRIDGE RD	2021-01-03	08:49:40	08:50:22	09:01:04	00:00:00	09:09:09	09:14:12	12:04:06	00:11:24	multiple calls
5,671	PALOS VERDES DR S & BARKENTINE RD	2021-01-14	20:43:52	20:45:08	20:55:35	00:00:00	21:17:29	21:17:44	21:40:41	00:11:43	multiple calls
11,462	COVECREST DR	2021-01-30	08:55:26	08:56:12	09:07:10	00:00:00	09:19:00	09:41:44	10:28:29	00:11:44	multiple calls
3419	VIA BARON	2021-01-09	07:42:10	07:43:53	07:54:01	00:00:00	08:12:41	08:28:10	08:57:49	00:11:51	distance
6828	ADMIRABLE DR	2021-01-17	18:39:51	18:40:40	18:51:42	19:04:12	00:00:00	00:00:00	00:00:00	00:11:51	distance
10,811	BERNICE DR	2021-01-28	15:25:53	15:26:31	15:37:44	15:43:29	00:00:00	00:00:00	00:00:00	00:11:51	multiple calls
5882	MENDON DR	2021-01-15	12:03:05	12:04:03	12:15:15	00:00:00	12:36:26	12:48:05	15:13:09	00:12:10	multiple calls
863	CLIPPER RD	2021-01-02	23:04:38	23:06:30	23:16:53	00:00:00	23:29:32	00:08:05	00:08:11	00:12:15	distance
7,967	GOYA DR	2021-01-20	18:02:56	18:04:07	18:15:18	18:28:04	00:00:00	00:00:00	00:00:00	00:12:22	multiple calls
9748	PALOS VERDES DR S	2021-01-25	18:20:43	18:23:07	18:33:06	00:00:00	18:49:25	18:57:47	19:44:55	00:12:23	distance
1,606	WINDPORT DR	2021-01-04	17:33:27	17:33:58	17:45:51	17:49:31	00:00:00	00:00:00	00:00:00	00:12:24	multiple calls
9803	SEA RAVEN DR	2021-01-25	21:46:01	21:48:00	21:58:39	00:00:00	22:13:45	22:35:56	00:03:53	00:12:38	distance
4,783	HAWTHORNE BLVD & PALOS VERDESDR W	2021-01-12	16:02:17	16:05:33	16:15:01	16:15:40	00:00:00	00:00:00	00:00:00	00:12:44	multiple calls
7673	VISTA MESA DR	2021-01-19	22:32:44	22:34:47	22:45:31	22:58:22	00:00:00	00:00:00	00:00:00	00:12:47	distance
7,741	VIA RIVERA	2021-01-20	05:55:28	05:58:39	06:08:17	06:18:47	00:00:00	00:00:00	00:00:00	00:12:49	distance
9010	S WESTERN AV	2021-01-23		18:46:58	18:59:06	00:00:00	19:11:28	19:24:12	20:03:12	00:12:57	multiple calls
10233	SEAGATE DR	2021-01-27	04:01:40	04:03:59	04:14:58	04:32:27	00:00:00	00:00:00	00:00:00	00:13:18	distance
3511	TERRANEA WY	2021-01-09	12:03:24	12:03:45	12:17:03	12:25:44	00:00:00	00:00:00	00:00:00	00:13:39	multiple calls

10,908	BERNICE DR	2021-01-28	19:29:04	19:32:00	19:42:52	00:00:00	19:52:54	20:03:53	20:42:50	00:13:48	multiple calls
5853	VIA CAMBRON	2021-01-15	10:38:57	10:40:20	10:53:00	00:00:00	11:04:05	11:19:41	12:02:57	00:14:03	multiple calls
3,974	PALO VISTA DR	2021-01-10	15:21:38	15:21:50	15:35:47	00:00:00	15:48:47	16:02:49	16:28:20	00:14:09	multiple calls
21	DIANORA DR	2021-01-01	01:00:16	01:01:20	01:14:32	01:33:35	00:00:00	00:00:00	00:00:00	00:14:16	distance
1240	OCEAN TERRACE DR	2021-01-03	19:18:45	19:20:39	19:33:06	20:30:47	00:00:00	00:00:00	00:00:00	00:14:21	multiple calls
7,716	PALOS VERDES DR S & NARCISSA DR	2021-01-20	01:30:12	01:33:01	01:44:45	01:50:06	00:00:00	00:00:00	00:00:00	00:14:33	distance
991	RUE DE LA PIERRE	2021-01-03	08:45:43	08:50:31	09:00:21	00:00:00	09:16:17	09:29:28	09:49:43	00:14:38	multiple calls
2,164	MIRALESTE DR	2021-01-06	06:00:28	06:01:20	06:15:07	00:00:00	06:29:25	06:36:50	07:05:35	00:14:39	multiple calls
1831	HIGHTIDE DR	2021-01-05	09:49:35	09:51:11	10:04:16	00:00:00	10:10:19	10:31:56	11:10:44	00:14:41	multiple calls
11,568	CREST RD	2021-01-30	14:59:24	15:00:16	15:14:39	00:00:00	15:33:12	15:49:24	16:43:24	00:15:15	multiple calls
6751	PALOS VERDES DR S & SCHOONER DR	2021-01-17	15:11:05	15:11:45	15:26:26	00:00:00	15:54:47	16:34:42	16:50:32	00:15:21	distance
540	CALLE AVENTURA & PALOS VERDESDR E	2021-01-02	08:49:44	08:50:43	09:05:39	00:00:00	09:15:32	09:30:07	10:13:46	00:15:55	multiple calls
3,903	VIA BORICA	2021-01-10	11:46:59	11:48:58	12:03:01	00:00:00	12:27:15	12:44:44	14:58:13	00:16:02	multiple calls
6754	NEWRIDGE DR	2021-01-17	15:16:09	15:16:58	15:32:41	00:00:00	15:49:05	15:56:54	17:20:32	00:16:32	multiple calls
739	GANADO DR	2021-01-02	17:22:53	17:24:36	17:40:01	17:47:26	00:00:00	00:00:00	00:00:00	00:17:08	multiple calls
1,489	OCEAN TRAILS DR	2021-01-04	12:53:07	12:53:32	13:11:31	00:00:00	13:20:15	13:38:26	14:52:55	00:18:24	multiple calls
5098	OCEAN GROVE DR	2021-01-13	12:12:16	12:14:15	12:31:15	00:00:00	12:41:15	12:51:48	13:03:58	00:18:59	multiple calls
1809	RUE LA FLEUR	2021-01-05	08:54:13	08:54:37	09:14:09	00:00:00	09:21:29	09:35:58	10:26:59	00:19:56	multiple calls
6836	DIAMONTE LN	2021-01-17	18:57:27	18:58:10	19:17:46	00:00:00	19:21:17	19:40:25	20:35:37	00:20:19	multiple calls



#### Rancho Palos Verdes

January 2021

Date Period	1-2	3-9	10-16	17-23	24-30	31	
Response Period	Week 1	Week 2	Week 3	Week 4	Week 5	Week 6	Total
0:00 to 8:59	10	43	34	36	46	7	176
9:00 to 14:59	3	16	9	12	9	1	50
15:00 +	2	2	2	3	1	0	10

Total Responses
Total On Time
Total Late

Week 1	Week2	Week3	Week4	Week 5	Week 6	Total
15	61	45	51	56	8	236
10	43	34	36	46	7	176
5	18	11	15	10	1	60

**Total Compliance: 74.6%** 

### **Rancho Palos Verdes February 2021**

Run#	PU Address	Date	Call Start	Enroute	AtScene	Cancel	Transport	Destination	Available	Response	Notes
13646	W CHANDELEUR DR	2021-02-05	05:36:49	05:40:25	05:45:56	00:00:00	06:01:16	06:10:23	06:30:40	00:09:07	Distance
12314	GANADO DR	2021-02-01	14:33:27	14:33:51	14:42:37	00:00:00	15:01:43	15:23:57	16:29:46	00:09:10	Distance
	S WESTERN AV	2021-02-16			00:00:00	17:42:19	00:00:00	00:00:00	00:00:00	00:09:12	Multiple Calls
	HAWKSMOOR DR	2021-02-05			13:44:10	00:00:00	13:57:14	14:19:43	14:52:00	00:09:16	Distance
	HYTE RD	2021-02-02		18:44:27	18:52:31	00:00:00	19:02:17	19:13:06	20:00:21	00:09:21	Multiple Calls
13133	BEACHVIEW DR	2021-02-03	17:47:16	17:48:53	17:56:40	00:00:00	18:15:14	18:34:15	18:59:25	00:09:24	Multiple Calls
15140	SADDLE RD	2021-02-09	06:29:19	06:31:15	06:38:54	00:00:00	06:54:07	07:09:20	07:24:02	00:09:35	Distance
15858	NANTASKET DR	2021-02-11	09:12:44	09:15:27	09:22:23	00:00:00	09:33:22	09:55:41	10:27:09	00:09:39	Distance
	BEACHVIEW DR	2021-02-13	08:59:15	09:03:13	09:08:54	00:00:00	09:49:05	10:04:34	11:21:09	00:09:39	Distance
21,123	VIA CAMBRON	2021-02-26	08:16:15	08:17:56	08:25:55	00:00:00	08:45:26	08:59:18	09:49:31	00:09:40	Distance
	ROTHROCK DR	2021-02-03		19:11:51	19:18:42	00:00:00	19:34:15	19:43:51	20:08:08	00:09:43	Multiple Calls
21,710	PALOS VERDES DR S	2021-02-27	19:25:37	19:27:59	00:00:00	19:35:22	00:00:00	00:00:00	00:00:00	00:09:45	Distance
13931	MIRALESTE DR	2021-02-05	20:59:21	21:01:10	21:09:09	00:00:00	21:18:54	21:31:31	21:59:20	00:09:48	Distance
14,051	PALOS VERDES DR W & HAWTHORNEBLVD	2021-02-06	06:18:24		06:28:31	06:36:54	00:00:00	00:00:00	00:00:00	00:10:07	Distance
17,468	NANTASKET DR	2021-02-15	19:19:50	19:22:01	19:29:58	00:00:00	19:51:13	20:08:13	21:25:03	00:10:08	Distance
	CAMINO PORVENIR	2021-02-27			01:51:09	02:26:38	00:00:00	00:00:00	00:00:00	00:10:16	Distance
15989	S WESTERN AV	2021-02-11		16:32:47	16:41:34	00:00:00	16:59:28	17:06:33	18:56:31	00:10:20	Multiple Calls
	PALOS VERDES DR E	2021-02-17	08:46:34	08:48:45	08:56:57	00:00:00	09:00:21	09:14:33	09:31:18	00:10:23	Distance
17,466	WILDBRIAR DR	2021-02-15	19:19:08	19:22:29	19:29:37	00:00:00	19:48:27	19:57:01	20:54:20	00:10:29	Multiple Calls
	S WESTERN AV	2021-02-26		10:32:37	10:42:22	10:45:03	00:00:00	00:00:00	00:00:00	00:10:39	Multiple Calls
16040	REDONDELA DR	2021-02-11	18:49:40	18:50:01	19:00:33	00:00:00	19:09:57	19:23:53	21:00:10	00:10:53	Multiple Calls
14,330	GUNTER RD	2021-02-06	20:07:05	20:07:53	20:18:00	20:35:51	00:00:00	00:00:00	00:00:00	00:10:55	Error
	ADMIRABLE DR	2021-02-04	11:16:33	11:17:37	11:27:35	00:00:00	11:40:00	11:55:53	12:57:44	00:11:02	Distance
13,491	CRESTWOOD ST	2021-02-04	17:46:07	17:46:39	17:57:10	00:00:00	18:12:06	18:16:06	19:01:28	00:11:03	Multiple Calls
15385	LA VISTA VERDE DR	2021-02-09	19:44:05	19:46:21	19:55:13	00:00:00	20:12:23	20:29:19	20:49:22	00:11:08	Distance
16017	AVENIDA DE MAGNOLIA	2021-02-11	17:57:24	17:58:25	18:08:40	00:00:00	18:39:05	18:51:38	20:17:05	00:11:16	Distance
17,740	FORRESTAL DR	2021-02-16	15:28:33	15:29:55	15:39:55	00:00:00	16:01:08	16:09:03	16:55:31	00:11:22	Distance
13158	SWEETBAY RD	2021-02-03	19:10:20	19:11:53	19:21:43	00:00:00	19:37:06	19:58:45	21:04:36	00:11:23	Distance
17,835	PALOS VERDES DR E	2021-02-16	21:40:02	21:43:01	21:51:31	00:00:00	22:20:43	22:31:02	23:12:44	00:11:29	Multiple Calls
14,022	TERRANEA WY	2021-02-06	02:44:52	02:47:15	02:56:35	00:00:00	03:38:42	03:55:04	04:24:54	00:11:43	Distance
18,159	PALOS VERDES DR S & NARCISSA DR	2021-02-17	20:06:21	20:07:50	20:18:08	20:18:32	00:00:00	00:00:00	00:00:00	00:11:47	Distance
21,136	GENERAL ST	2021-02-26	09:24:35	09:25:37	09:36:23	09:44:56	00:00:00	00:00:00	00:00:00	00:11:48	Multiple Calls
16745	VIGILANCE DR	2021-02-13	20:49:16	20:51:09	21:01:21	21:20:48	00:00:00	00:00:00	00:00:00	00:12:05	Distance
19,625	LA ROTONDA DR	2021-02-22	04:12:41	04:15:05	04:25:31	00:00:00	04:52:00	05:15:55	05:34:24	00:12:50	Distance
16,142	SEAGLEN DR	2021-02-12	04:35:55	04:37:56	04:49:04	00:00:00	04:58:56	05:16:43	05:49:08	00:13:09	Distance
16,800	CADDINGTON DR	2021-02-14	00:10:36	00:13:10	00:23:46	00:00:00	00:31:51	00:40:46	00:56:34	00:13:10	Multiple Calls
17,604	PALOS VERDES DR S	2021-02-16	07:58:16	08:01:40	08:11:53	00:00:00	08:39:13	09:02:46	09:34:25	00:13:37	Distance
16,172	LA ROTONDA DR	2021-02-12	07:49:38	07:52:25	08:03:33	08:14:49	00:00:00	00:00:00	00:00:00	00:13:55	Distance
17,233	FRUIT TREE RD	2021-02-15	06:55:45	07:04:15	07:09:41	00:00:00	07:27:40	07:44:33	08:08:34	00:13:56	Multiple Calls
18,349	GRANDPOINT LN	2021-02-18	11:35:59	11:38:30	11:50:14	12:00:47	00:00:00	00:00:00	00:00:00	00:14:15	Multiple Calls
18,910	SEACLIFF DR	2021-02-20	01:54:32	01:58:34	02:09:05	00:00:00	02:30:07	02:38:21	03:05:23	00:14:33	Distance
12154	SEAGATE DR	2021-02-01	04:18:57	04:21:35	04:34:07	00:00:00	04:55:03	05:12:18	05:30:31	00:15:10	Distance
12330	DIANORA DR	2021-02-01	15:30:04	15:31:23	15:46:06	15:53:37	00:00:00	00:00:00	00:00:00	00:16:02	Multiple Calls



#### Rancho Palos Verdes

February 2021

Date Period	1-6	7-13	14-20	21-27	28		
Response Period	Week 1	Week 2	Week 3	Week 4	Week 5	Week 6	Total
0:00 to 8:59	30	32	42	42	10		156
9:00 to 14:59	13	10	12	6	0		41
15:00 +	2	0	0	0	0		2

Total Responses
Total On Time
Total Late

Week 1	Week2	Week3	Week4	Week 5	Week 6	Total
45	42	54	48	10	0	199
30	32	42	42	10	0	156
15	10	12	6	0	0	43

**Total Compliance: 78.4%** 

#### **Rancho Palos Verdes March 2021**

Run#	PU Address	Date	Call Start	Enroute	AtScene	Cancel	Transport	Destination	Available	Response	Notes
27,804	CALLE AVENTURA	2021-03-17	11:34:24	11:34:56	11:43:35	00:00:00	11:55:23	12:11:35	12:40:54	00:09:11	Multiple Calls
29812	MOUNT ROSE RD	2021-03-22	14:13:22	14:13:49	14:22:36	00:00:00	14:40:17	14:51:17	15:28:08	00:09:14	Multiple Calls
33,091	AVENIDA FELICIANO	2021-03-31	15:15:24	15:15:51	15:24:44	00:00:00	15:34:09	16:04:20	16:45:41	00:09:20	Multiple Calls
31,300	GRANDPOINT LN	2021-03-26	19:04:59	19:05:56	19:14:20	00:00:00	19:27:58	19:47:25	20:58:17	00:09:21	Multiple Calls
24,681	ENROSE AV	2021-03-08	08:22:20	08:23:35	08:31:51	00:00:00	08:47:55	08:52:10	09:09:25	00:09:31	Multiple Calls
24,163	PALOS VERDES DR S & TRUMP NATIONAL DR	2021-03-06	17:04:58	17:06:02	00:00:00	17:14:32	00:00:00	00:00:00	00:00:00	00:09:34	Extended Distance
32,220	HAWTHORNE BLVD	2021-03-29	09:26:22	09:26:58	09:36:05	00:00:00	09:48:00	09:58:58	10:25:14	00:09:43	Multiple Calls
31,986	COASTSITE DR	2021-03-28	16:46:57	16:47:41	16:56:42	00:00:00	17:24:26	17:41:31	18:14:31	00:09:45	Extended Distance
29745	CAYUSE LN	2021-03-22	11:18:26	11:18:57	11:28:13	00:00:00	11:39:45	11:54:46	12:39:56	00:09:47	Extended Distance
31,519	S WESTERN AV	2021-03-27	11:37:20	11:39:35	11:47:07	00:00:00	11:56:09	11:59:57	12:31:30	00:09:47	Multiple Calls
30,480	REDONDELA DR	2021-03-24	11:27:13	11:27:23	11:37:09	11:38:18	00:00:00	00:00:00	00:00:00	00:09:56	Crew Error
30,061	PALOS VERDES DR E	2021-03-23	08:47:48	08:49:11	08:57:45	09:11:29	00:00:00	00:00:00	00:00:00	00:09:57	Extended Distance
23,146	LA ROTONDA DR	2021-03-03	21:50:45	21:51:52	22:00:48	22:17:59	00:00:00	00:00:00	00:00:00	00:10:03	Extended Distance
27,239	BERRY HILL DR	2021-03-15	18:59:56	19:01:33	19:10:00	00:00:00	19:27:59	19:44:48	20:19:10	00:10:04	Extended Distance
32,823	PALOS VERDES DR W & HAWTHORNEBLVD	2021-03-30	20:55:27	20:56:55	21:05:34	00:00:00	21:15:41	21:29:18	22:31:21	00:10:07	Extended Distance
27,311	SANTA RENA DR	2021-03-16	00:59:21	00:59:59	01:09:32	00:00:00	01:19:19	01:25:54	01:40:30	00:10:11	Multiple Calls
23,791	SEAGLEN DR	2021-03-05	16:49:57	16:50:46	17:00:13	00:00:00	17:22:35	17:36:29	18:03:49	00:10:16	Extended Distance
25,524	CREST RD & PALOS VERDES DR E	2021-03-10	17:10:21	17:11:15	17:20:37	00:00:00	17:30:59	17:42:03	18:18:48	00:10:16	Extended Distance
32,876	VIA CAMBRON	2021-03-31	00:27:08	00:29:02	00:37:34	00:00:00	00:51:41	01:06:33	01:20:33	00:10:26	Extended Distance
22,699	S WESTERN AV	2021-03-02	15:51:04	15:51:50	00:00:00	16:01:30	00:00:00	00:00:00	00:00:00	00:10:26	Extended Distance
33,250	CALZADA DR	2021-03-31	22:38:25	22:39:46	22:48:51	00:00:00	23:03:03	23:08:56	23:32:56	00:10:26	Multiple Calls
32,431	HOMEWORTH DR	2021-03-29	19:23:35	19:24:21	19:34:06	00:00:00	19:43:46	20:08:19	20:48:34	00:10:31	Multiple Calls
30,137	CALLE QUIETA	2021-03-23	12:08:35	12:08:54	12:19:15	00:00:00	12:31:51	12:43:08	13:19:32	00:10:40	Multiple Calls
31,437	VIA CAMBRON	2021-03-27	06:16:38	06:19:21	06:27:23	00:00:00	06:41:06	07:05:54	07:16:34	00:10:45	Extended Distance
24,580	TARAPACA RD	2021-03-07	21:45:22	21:47:22	21:56:15	00:00:00	22:07:02	22:13:08	23:06:55	00:10:53	Extended Distance
31,223	MENOMINEE PL	2021-03-26	15:18:29	15:19:06	00:00:00	15:29:41	00:00:00	00:00:00	00:00:00	00:11:12	Multiple Calls
32,593	REDONDELA DR	2021-03-30	09:05:23	09:06:39	09:16:38	00:00:00	09:24:52	09:32:51	10:02:05	00:11:15	Multiple Calls
26,472	VISTA MADERA	2021-03-13	13:33:28	13:34:35	13:44:44	00:00:00	13:53:17	14:07:27	14:39:15	00:11:16	Multiple Calls
26,359	VIA CAMBRON	2021-03-13	06:19:50	06:22:27	06:31:12	00:00:00	06:43:25	06:57:17	07:14:57	00:11:22	Extended Distance
27,984	BARKENTINE RD & ARROWROOT LN	2021-03-17	19:06:47	19:08:47	19:18:09	00:00:00	19:27:45	19:43:43	20:15:40	00:11:22	Extended Distance
26,366	DAUNTLESS DR	2021-03-13	07:11:32	07:12:15	07:22:59	07:26:22	00:00:00	00:00:00	00:00:00	00:11:27	Extended Distance
28,569	NARCISSA DR	2021-03-19	10:38:12	10:39:13	10:49:40	11:09:48	00:00:00	00:00:00	00:00:00	00:11:28	Extended Distance
29,266	VIA VELARDO	2021-03-21		05:07:12				00:00:00	00:00:00	00:11:30	Extended Distance
25,900	COASTSITE DR	2021-03-11	19:27:46	19:29:32	19:39:20	00:00:00	20:02:45	20:23:18	20:54:34	00:11:34	Extended Distance
28,207	OCEAN TRAILS DR	2021-03-18	11:16:12	11:17:32	11:27:46	11:48:21	00:00:00	00:00:00	00:00:00	00:11:34	Extended Distance
32,199	PALOS VERDES DR E	2021-03-29	08:41:24	08:42:41	08:53:10	00:00:00	09:08:13	09:22:35	10:10:55	00:11:46	Extended Distance
29875	S WESTERN AV	2021-03-22	17:35:51	17:38:27	17:47:51	00:00:00	18:01:31	18:01:43	19:11:16	00:12:00	Multiple Calls
24,438	CINNAMON LN	2021-03-07	12:41:27	12:42:30	12:53:37	00:00:00	13:21:09	13:34:13	13:55:07	00:12:10	Extended Distance
31,274	PASEO DE LA LUZ	2021-03-26	17:50:06	17:52:17	18:02:21	00:00:00	18:14:47	18:31:17	19:44:50	00:12:15	Extended Distance
23,422	PALOS VERDES DR S	2021-03-04	16:15:18	16:17:38	16:27:39	16:33:30	00:00:00	00:00:00	00:00:00	00:12:21	Extended Distance
32,169	PALOS VERDES DR E	2021-03-29	06:00:06	06:01:55	06:12:30	00:00:00	06:29:26	06:42:47	07:11:15	00:12:24	Extended Distance
26,086	S WESTERN AV	2021-03-12	10:38:23	10:39:16	10:51:01	10:54:05	00:00:00	00:00:00	00:00:00	00:12:38	Multiple Calls
29635	VIA BARON	2021-03-22	03:27:33	03:30:03	03:40:16	00:00:00	04:01:08	04:14:04	04:29:22	00:12:43	Extended Distance
22,186	NARCISSA DR	2021-03-01	07:52:07	07:54:00	08:04:51	00:00:00	08:16:57	08:31:49	09:08:05	00:12:44	Extended Distance

27,804	CALLE AVENTURA	2021-03-17	11:34:24	11:34:56	11:43:35	00:00:00	11:55:23	12:11:35	12:40:54	00:09:11	Multiple Calls
22,262	SADDLE RD	2021-03-01	12:19:36	12:21:07	12:32:22	00:00:00	12:46:07	13:06:12	13:38:41	00:12:46	Extended Distance
28,307	AVENIDA APRENDA	2021-03-18	15:31:24	15:31:54	15:44:11	15:44:53	00:00:00	00:00:00	00:00:00	00:12:47	Multiple Calls
31,402	DIAMONTE LN	2021-03-27	02:01:31	02:04:49	02:14:22	00:00:00	02:27:52	02:43:12	03:05:20	00:12:51	Extended Distance
31,802	PALOS VERDES DR E	2021-03-28	05:55:16	05:58:03	06:08:27	00:00:00	06:25:11	06:33:33	06:58:05	00:13:11	Extended Distance
29966	S WESTERN AV	2021-03-22	23:08:12	23:10:25	23:21:35	00:00:00	23:39:11	23:40:40	00:03:44	00:13:23	Multiple Calls
28,092	VISTA PACIFICA	2021-03-18	01:57:07	01:59:32	02:10:41	03:22:29	00:00:00	00:00:00	00:00:00	00:13:34	Extended Distance
24,407	CALLE AVENTURA	2021-03-07	11:04:37	11:05:29	11:19:34	00:00:00	11:36:38	11:50:14	12:15:22	00:14:57	Extended Distance
30,525	SEA RAVEN DR	2021-03-24	13:26:13	13:27:06	13:41:12	00:00:00	14:04:47	14:26:39	15:35:44	00:14:59	Extended Distance
27,914	VIA RIVERA	2021-03-17	15:45:47	15:46:44	16:01:28	00:00:00	16:19:34	16:40:15	17:39:04	00:15:41	Multiple Calls
24,188	LA VISTA VERDE DR	2021-03-06	18:44:54	18:46:32	19:02:04	19:29:53	00:00:00	00:00:00	00:00:00	00:17:10	Extended Distance



#### Rancho Palos Verdes

March 2021

Date Period	1-6	7-13	14-20	21-27	28-31		
Response Period	Week 1	Week 2	Week 3	Week 4	Week 5	Week 6	Total
0:00 to 8:59	35	35	29	48	26		173
9:00 to 14:59	7	10	8	16	11		52
15:00 +	1	0	1	0	0		2

Total Responses
Total On Time
Total Late

Week 1	Week2	Week3	Week4	Week 5	Week 6	Total
43	45	38	64	37	0	227
35	35	29	48	26	0	173
8	10	9	16	11	0	54

**Total Compliance: 76.2%** 

## **Rolling Hills Estates January 2021**

Run#	PU Address	Date	Call Start	Enroute	AtScene	Cancel	Transport	Destination	Available	Response	Notes
6774	PALOS VERDES DR N & BRANDING IRON LN	2021-01-17	16:04:07	16:04:49	16:13:31	16:19:22	00:00:00	00:00:00	00:00:00	00:09:24	Multiple Calls
3626	PLEASANT HILL DR	2021-01-09	17:46:36	17:47:02	17:56:25	00:00:00	18:12:06	18:17:43	18:51:51	00:09:49	Multiple Calls
3,134	WILLOW WOOD RD	2021-01-08	14:00:56	14:04:15	14:11:12	00:00:00	14:19:53	14:31:20	15:32:44	00:10:16	Multiple Calls
8,018	HITCHING POST DR	2021-01-20	20:52:02	20:52:55	21:02:21	00:00:00	21:19:10	21:28:24	22:47:57	00:10:19	Multiple Calls
4,829	ROCKBLUFF DR	2021-01-12	18:07:47	18:08:45	18:20:30	00:00:00	18:34:57	18:57:24	20:16:19	00:12:43	Multiple Calls



#### Rolling Hills Estates

January 2021

Date Period	1-2	3-9	10-16	17-23	24-30	31	
Response Period	Week 1	Week 2	Week 3	Week 4	Week 5	Week 6	Total
0:00 to 8:59	1	8	7	13	11	1	41
9:00 to 14:59	0	2	1	2	0	0	5
15:00 +	0	0	0	0	0	0	0

Total Responses
Total On Time
Total Late

Week 1	Week2	Week3	Week4	Week 5	Week 6	Total
1	10	8	15	11	1	46
1	8	7	13	11	1	41
0	2	1	2	0	0	5

**Total Compliance: 89.1%** 

#### **Rolling Hills Estates February 2021**

Run#	PU Address	Date	Call Start	Enroute	<b>AtScene</b>	Cancel	Transport	Destination	Available	Response	Notes
20,089	GAUCHO DR	2021-02-23	10:13:12	10:13:56	10:22:29	00:00:00	10:50:56	11:03:13	11:28:48	00:09:17	Multiple Calls



#### Rolling Hills Estates

February 2021

Date Period	1-6	7-13	14-20	21-27	28		
Response Period	Week 1	Week 2	Week 3	Week 4	Week 5	Week 6	Total
0:00 to 8:59	9	6	6	17	3		41
9:00 to 14:59	0	0	0	1	0		1
15:00 +	0	0	0	0	0		0

Total Responses
Total On Time
Total Late

Week 1	Week2	Week3	Week4	Week 5	Week 6	Total
9	6	6	18	3	0	42
9	6	6	17	3	0	41
0	0	0	1	0	0	1

**Total Compliance: 97.6%** 

## **Rolling Hills Estates March 2021**

Run	# PU Address	Date	Call Start	Enroute	<b>AtScene</b>	Cancel	Transport	Destination	Available	Response	Notes
32,66	CRENSHAW BLVD & PALOS VERDES DR N	2021-03-30	13:11:58	13:13:11	13:22:30	00:00:00	13:31:08	13:44:14	14:33:43	00:10:32	Error



#### Rolling Hills Estates

March 2021

Date Period	1-6	7-13	14-20	21-27	28-31		
Response Period	Week 1	Week 2	Week 3	Week 4	Week 5	Week 6	Total
0:00 to 8:59	13	11	5	15	7		51
9:00 to 14:59	0	0	0	0	1		1
15:00 +	0	0	0	0	0		0

Total Responses
Total On Time
Total Late

Week 1	Week2	Week3	Week4	Week 5	Week 6	Total
13	11	5	15	8	0	52
13	11	5	15	7	0	51
0	0	0	0	1	0	1

**Total Compliance: 98.1%** 

### **Rolling Hills January 2021**

Run#	PU Address	Date	Call Start	Enroute	<b>AtScene</b>	Cancel	Transport	Destination	Available	Response	Notes
8919	REATA LN	2021-01-23	14:08:00	14:09:02	14:17:28	14:28:23	00:00:00	00:00:00	00:00:00	00:09:28	Distance



#### Rolling Hills

January 2021

Date Period	1-2	3-9	10-16	17-23	24-30	31	
Response Period	Week 1	Week 2	Week 3	Week 4	Week 5	Week 6	Total
0:00 to 8:59	1	1	1	1	1	0	5
9:00 to 14:59	0	0	0	1	0	0	1
15:00 +	0	0	0	0	0	0	0

Total Responses
Total On Time
Total Late

Week 1	Week2	Week3	Week4	Week 5	Week 6	Total
1	1	1	2	1	0	6
1	1	1	1	1	0	5
0	0	0	1	0	0	1

**Total Compliance: 83.3%** 

#### **Rolling Hills February 2021**

Run # PU Address Date Call Start Enroute AtScene Cancel Transport Destination Available Response Notes



#### Rolling Hills

February 2021

Date Period	1-6	7-13	14-20	21-27	28		
Response Period	Week 1	Week 2	Week 3	Week 4	Week 5	Week 6	Total
0:00 to 8:59	3	2	0	2	0		7
9:00 to 14:59	0	0	0	0	0		0
15:00 +	0	0	0	0	0		0

Total Responses
Total On Time
Total Late

Week 1	Week2	Week3	Week4	Week 5	Week 6	Total
3	2	0	2	0	0	7
3	2	0	2	0	0	7
0	0	0	0	0	0	0

**Total Compliance: 100.0%** 

### **Rolling Hills March 2021**

Run#	PU Address	Date	Call Start	Enroute	<b>AtScene</b>	Cancel	Transport	Destination	Available	Response	Notes
23,442	EASTFIELD DR	2021-03-04	16:52:53	16:53:53	17:02:37	17:45:00	00:00:00	00:00:00	00:00:00	00:09:44	Extended Distance
23,746	PALOS VERDES DR E	2021-03-05	14:42:01	14:42:45	14:52:03	00:00:00	15:07:56	15:18:05	16:02:36	00:10:02	Multiple Calls
30,831	EASTFIELD DR	2021-03-25	12:57:35	12:59:43	13:08:30	00:00:00	13:18:23	13:36:40	14:22:44	00:10:55	Extended Distance
24,298	POPPY TR	2021-03-07	00:40:19	00:42:45	00:52:40	00:00:00	01:34:43	01:34:49	02:36:14	00:12:21	Extended Distance



#### Rolling Hills

March 2021

Date Period	1-6	7-13	14-20	21-27	28-31		
Response Period	Week 1	Week 2	Week 3	Week 4	Week 5	Week 6	Total
0:00 to 8:59	2	3	1	1	3		10
9:00 to 14:59	2	1	0	1	0		4
15:00 +	0	0	0	0	0		0

Total Responses
Total On Time
Total Late

Week 1	Week2	Week3	Week4	Week 5	Week 6	Total
4	4	1	2	3	0	14
2	3	1	1	3	0	10
2	1	0	1	0	0	4

**Total Compliance: 71.4%** 







REGIONAL CONTRACT LAW Agenda Item No. 7-A Meeting Date: 5-13-21

#### **MEMORANDUM**

TO: REGIONAL CONTRACT LAW COMMITTEE

FROM: CITY MANAGERS

DATE: MAY 13, 2021

INSTALLATION OF CITY SEAL DECALS ON SHERIFF SUBJECT:

**VEHICLES** 

PREPARED BY: McKenzie Bright, Rancho Palos Verdes Administrative Analyst

#### RECOMMENDATIONS

- 1) Review potential options to consider installing joint city seals on Sheriff's vehicles and provide direction on the Committee's preferred option; and
- 2) Direct Staff to return at the August 12, 2021 RCLC meeting with design approval from the Sheriff's Department and an update on the installation process.

#### **BACKGROUND AND DISCUSSION**

Cities that contract with the Los Angeles Sheriff's Department have the option to install a decal of the city seal or logo on the rear passenger doors of many Sheriff's vehicles.

In 2017, under Sheriff McDonnell, the Department stepped away from having city logos alongside the Sheriff logo. However, Sheriff Villanueva indicated at the 33rd Annual Contract City Managers' Educational Seminar in March 2021 that he would like to see city decals on every Sheriff vehicle.

In order to enhance visibility of the Sheriff's deputies serving the cities of Rancho Palos Verdes, Rolling Hills, and Rolling Hills Estates, the RCLC may consider installing decals on contracted vehicles. The benefit of having these logos, is to have a visible indication that the Lomita Sheriff's Station is serving the three cities on the Peninsula.

REGIONAL CONTRACT LAW COMMITTEE INSTALLATION OF CITY SEALS ON SHERIFF VEHICLES MAY 13, 2021

However, as the Sheriff's Department uses mutual aid, every vehicle on patrol on the Peninsula may not belong to the Lomita Sheriff's Station. A vehicle with a Peninsula cities decal may be called to respond in other cities, or vehicles with other cities' logos may be called to assist on the Peninsula.

The image below illustrates a current example of an installed city logo.



The Sheriff's Department can install city decals on any of the patrol cars assigned to the Peninsula, at no cost to the cities.

Staff has prepared some options for combined-city decals. The first two options are of the three cities on the Peninsula only, the third includes the City of Lomita. If the Committee would like to move forward with the third option, Staff will work with the City of Lomita to assess their interest. Having a four-city logo may maximize the potential for having a vehicle with a logo responding to calls on the Peninsula.

Option 1: Clustered Peninsula Cities



Alternate text to consider: Proudly Serving Peninsula Cities

REGIONAL CONTRACT LAW COMMITTEE INSTALLATION OF CITY SEALS ON SHERIFF VEHICLES MAY 13, 2021 7-A

Option 2: Evenly Spaced Peninsula Cities



Option 3: Cities of the Lomita Station Service Area



Below illustrates a mockup of each of the options on a Sheriff's vehicle.



REGIONAL CONTRACT LAW COMMITTEE INSTALLATION OF CITY SEALS ON SHERIFF VEHICLES MAY 13, 2021 7-A

#### CONCLUSION

It is recommended that the RCLC review and provide direction on installing city seals on Sheriff vehicles. If the Committee would like to move forward with installing decals, Staff will receive approval for the chosen design from the Sheriff's Department and will return at the August 13, 2021 RCLC meeting with an update on the installation process.